

## NOTES

All distances and areas are approximate only and subject to final survey. Cadastre courtesy of LIST (TASMAP) - State of Tasmania / Detail Survey AHamilton & Assoc. Background Aerial Image - ESRI layer from LIST Website. Contours derived from processing the following LIDAR data; The LiDAR dataset was collected as part of the Swansea Irrigation 2014 - LIDAR dataset; a project commissioned by Forestry Tasmania and delivered by AAM.

Data was sourced from Geoscience Australia

ANDY HAMILTON & ASSOCIATES - CONSULTING LAND SURVEYORS PO Box 12, KINGSTON BEACH 7050

M: 0418 593 300 E: ashassoc@bigpond.com

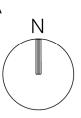
Scale 1:2500 (A3) Datum: Horizontal - GDA94 Vertical - AHD

Contour Interval: 1.0m

Registered Surveyor ...

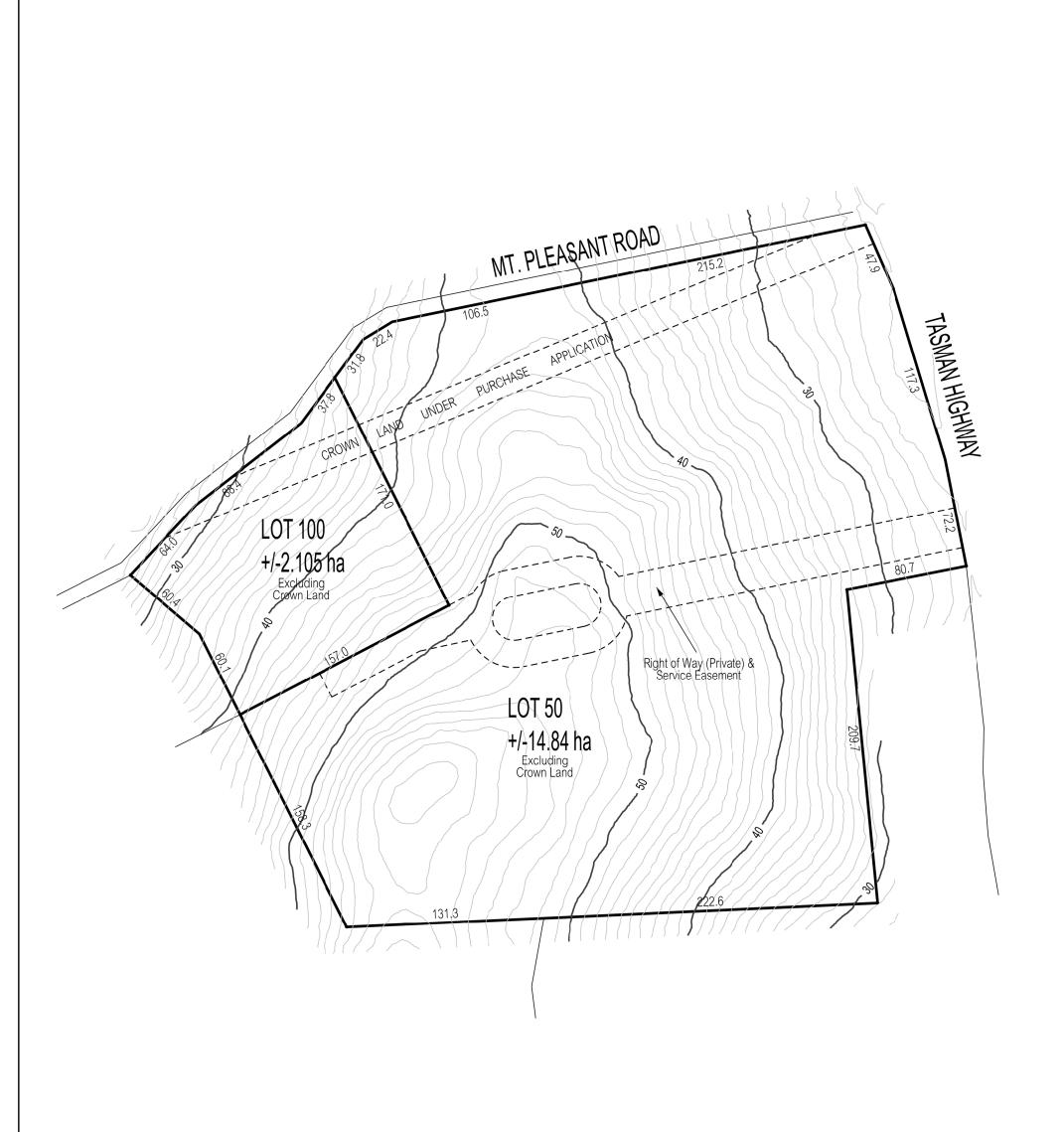
## PROPOSAL PLAN

Tasman Highway / Mt Pleasant Road SWANSEA



cadastral, engineering and hydrographic surveying planning and development management resurfacing overlay control specialists fully digitised service

File No: 8190



## **NOTES**

All distances and areas are approximate only and subject to final survey. Cadastre courtesy of LIST (TASMAP) - State of Tasmania / Detail Survey AHamilton & Assoc. Background Aerial Image - ESRI layer from LIST Website. Contours derived from processing the following LIDAR data; The LiDAR dataset was collected as part of the Swansea Irrigation 2014 - LIDAR dataset; a project commissioned by Forestry Tasmania and delivered by AAM. Data was sourced from Geoscience Australia

ANDY HAMILTON & ASSOCIATES - CONSULTING LAND SURVEYORS PO Box 12, KINGSTON BEACH 7050

M: 0418 593 300 E: ashassoc@bigpond.com

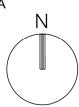
Scale 1:2500 (A3) Datum: Horizontal - GDA94

Contour Interval: 1.0m Registered Surveyor ......

File No: 8190 Vertical - AHD

## PROPOSAL PLAN

Tasman Highway / Mt Pleasant Road SWANSEA



cadastral, engineering and hydrographic surveying planning and development management resurfacing overlay control specialists fully digitised service