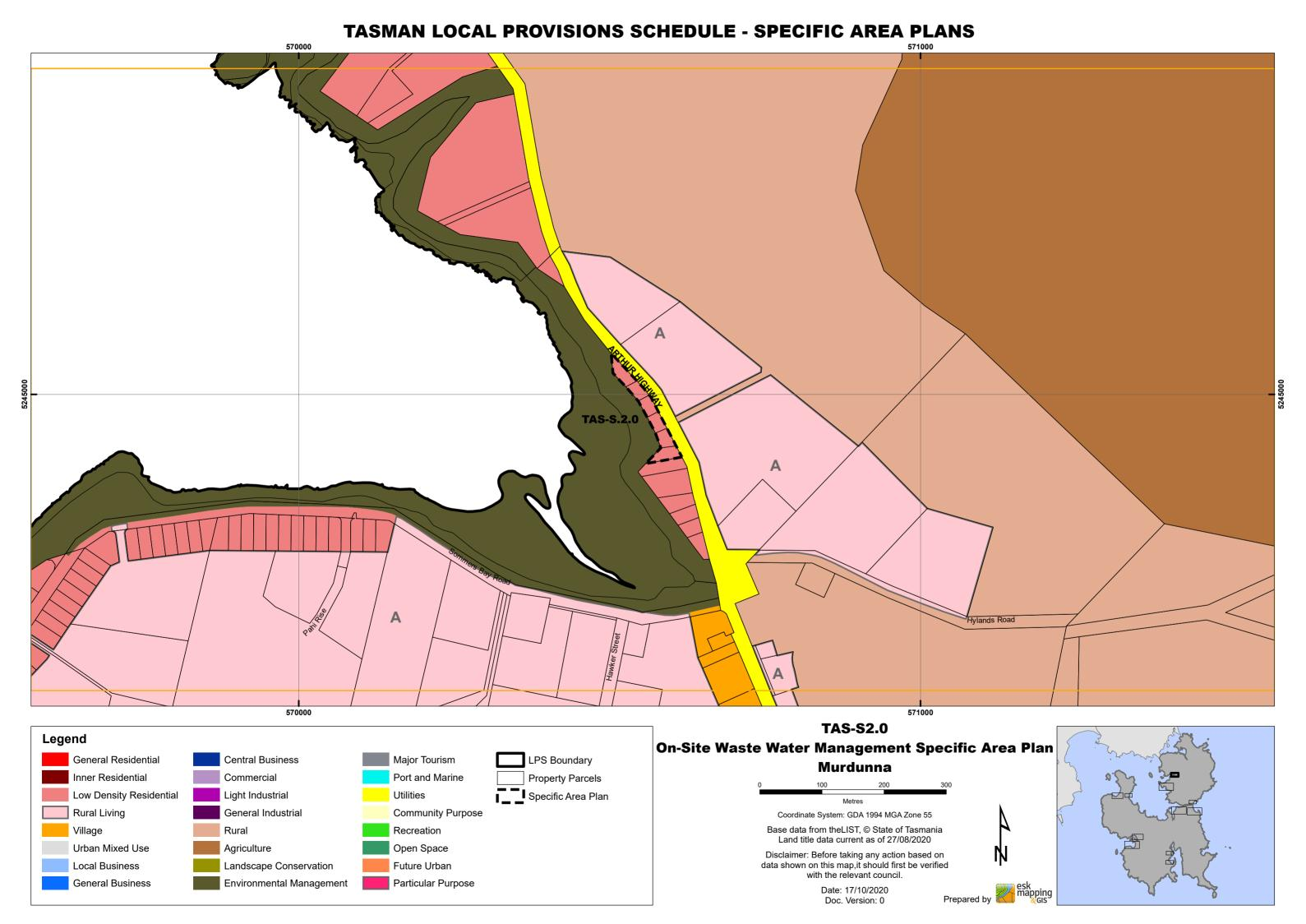
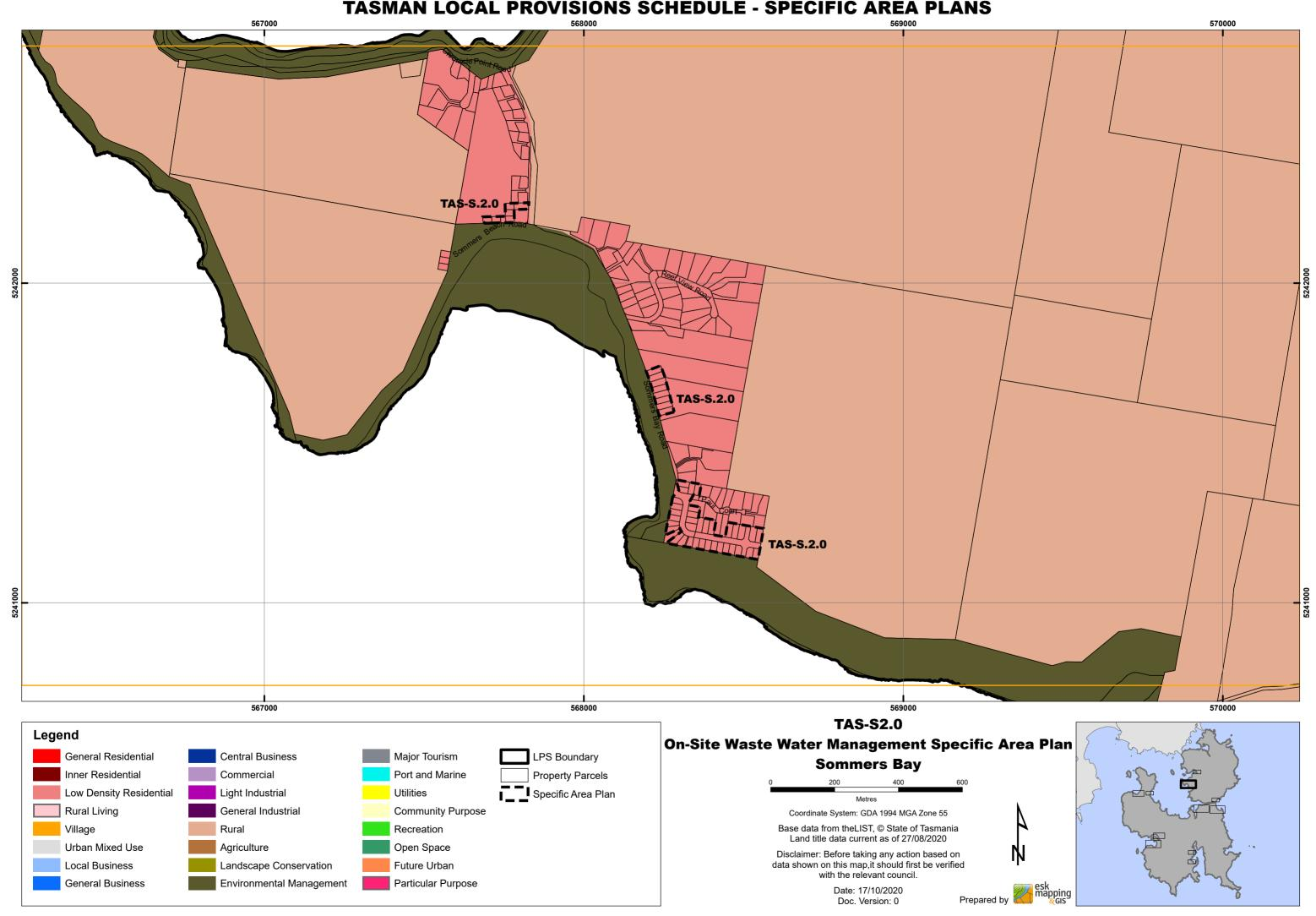
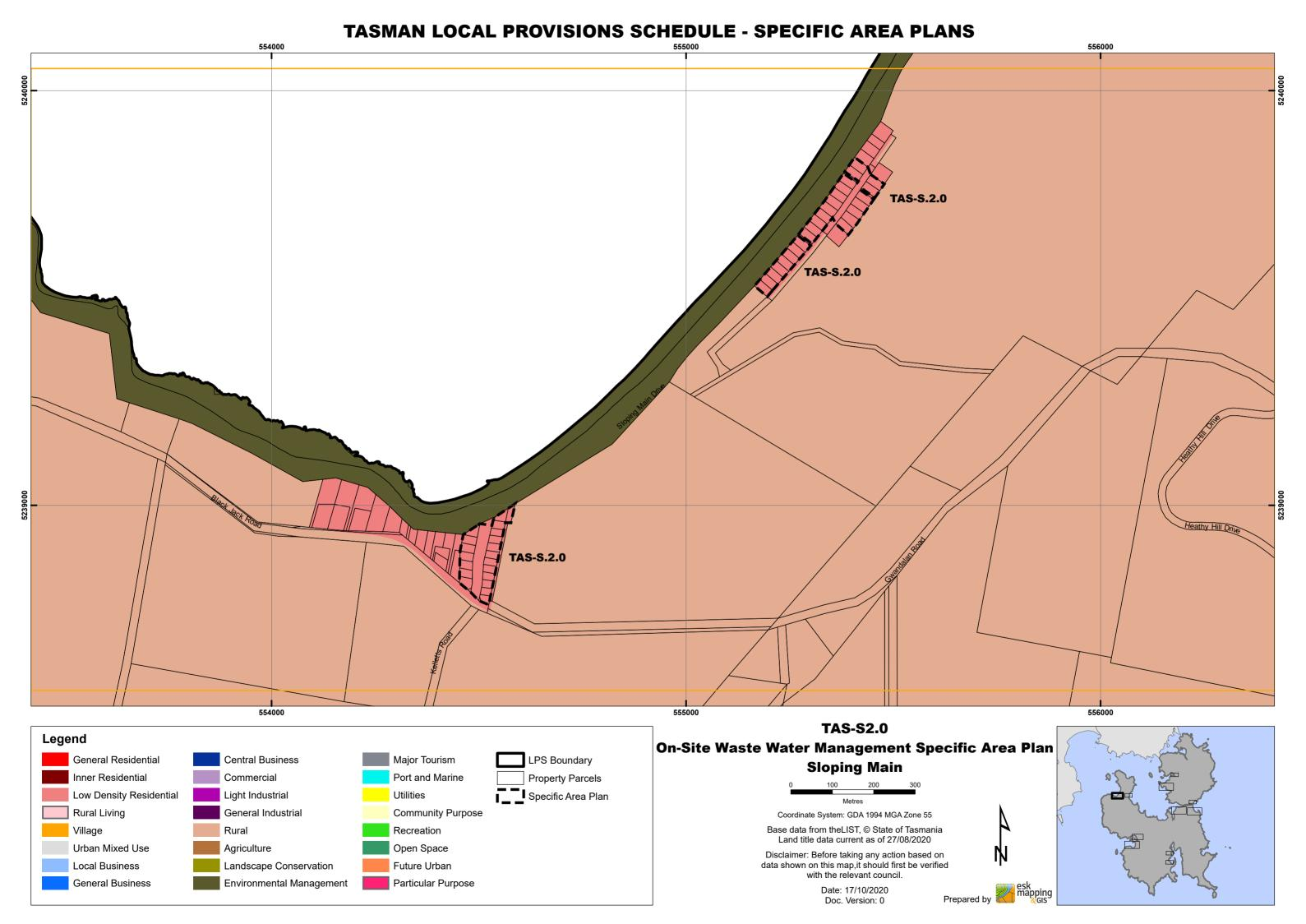


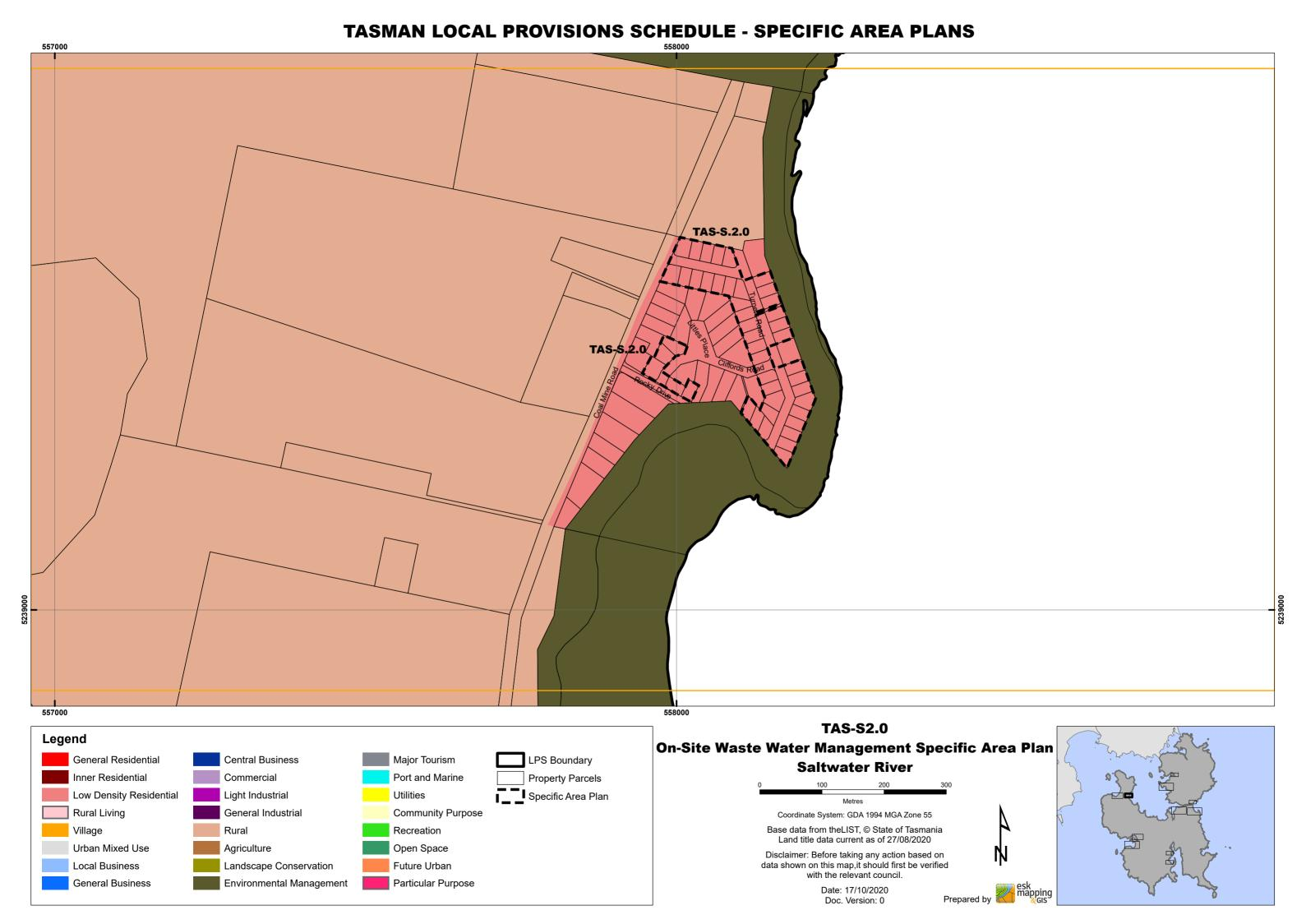
TASMAN LOCAL PROVISIONS SCHEDULE - SPECIFIC AREA PLANS 567000 566000 570000 **Port Arthur Port Arthur** 568000 **TAS-S1.0** Legend **Port Arthur Historic Site Specific Area Plan** General Residential Central Business Major Tourism LPS Boundary **MAP 1 OF 2** Inner Residential Commercial Port and Marine Property Parcels Specific Area Plan Low Density Residential Light Industrial Utilities Rural Living General Industrial Community Purpose Coordinate System: GDA 1994 MGA Zone 55 Base data from the LIST, © State of Tasmania Village Rural Recreation Land title data current as of 27/08/2020 Urban Mixed Use Open Space Agriculture Disclaimer: Before taking any action based on data shown on this map,it should first be verified Local Business Future Urban Landscape Conservation with the relevant council. General Business **Environmental Management** Particular Purpose Date: 17/10/2020 Doc. Version: 0

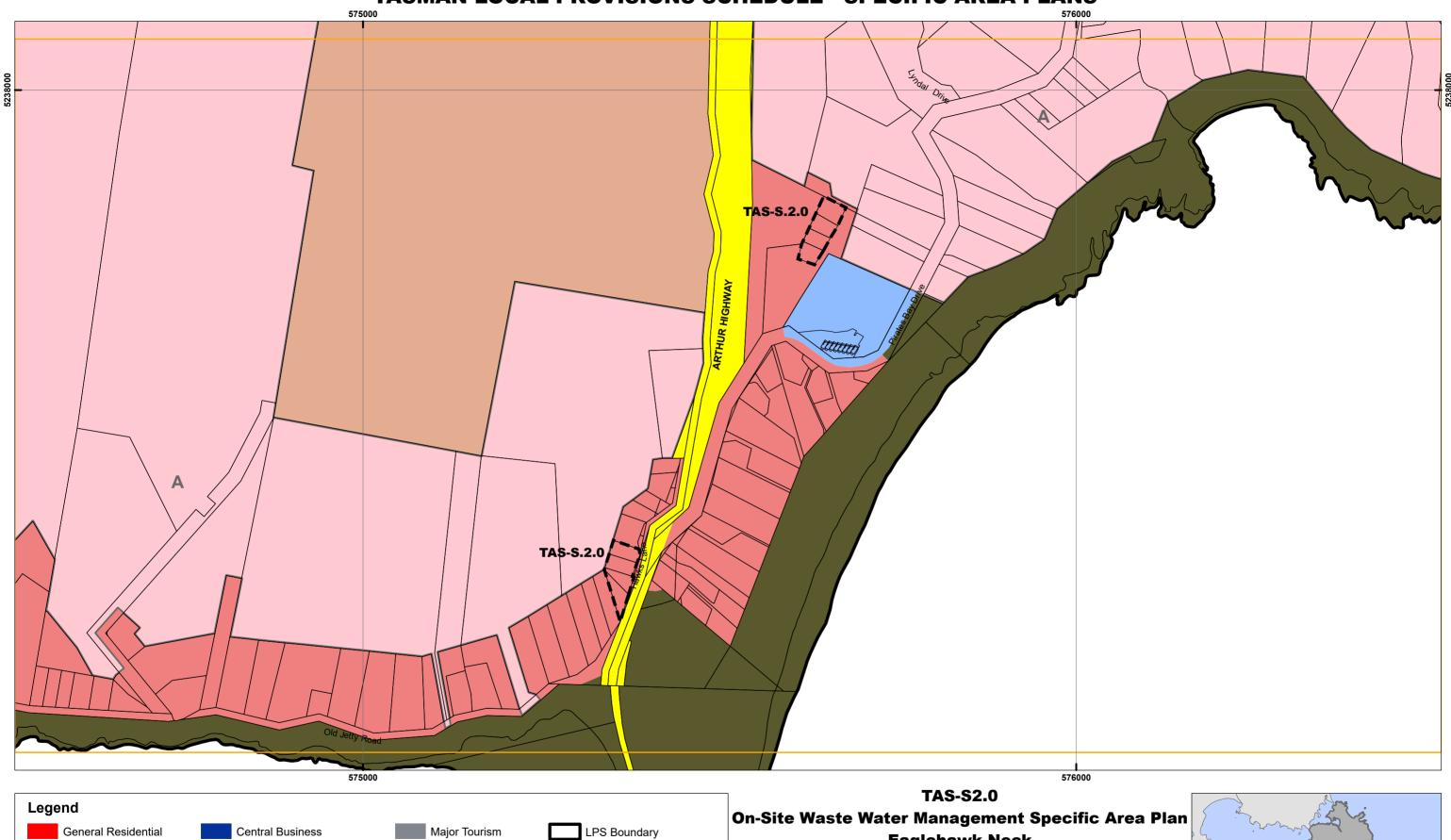
TASMAN LOCAL PROVISIONS SCHEDULE - SPECIFIC AREA PLANS 567000 566000 570000 566000 567000 568000 571000 **TAS-S1.0** Legend **Port Arthur Historic Site Specific Area Plan** General Residential Central Business Major Tourism LPS Boundary **MAP 2 OF 2** Port and Marine Inner Residential Commercial Property Parcels Specific Area Plan Low Density Residential Light Industrial Utilities Rural Living General Industrial Community Purpose Coordinate System: GDA 1994 MGA Zone 55 Base data from the LIST, © State of Tasmania Land title data current as of 27/08/2020 Village Rural Recreation Urban Mixed Use Open Space Agriculture Disclaimer: Before taking any action based on data shown on this map,it should first be verified Local Business Future Urban Landscape Conservation with the relevant council. General Business **Environmental Management** Particular Purpose Date: 17/10/2020 Doc. Version: 0

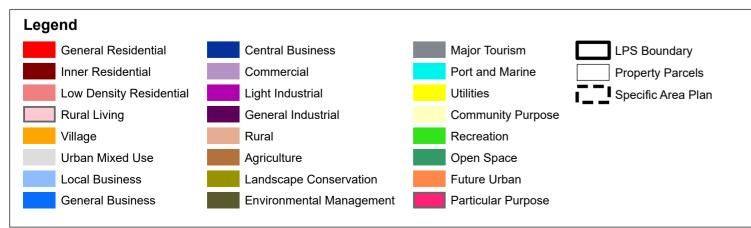












Eaglehawk Neck

Coordinate System: GDA 1994 MGA Zone 55 Base data from theLIST, © State of Tasmania Land title data current as of 27/08/2020

Disclaimer: Before taking any action based on data shown on this map,it should first be verified with the relevant council.

> Date: 17/10/2020 Doc. Version: 0





TASMAN LOCAL PROVISIONS SCHEDULE - SPECIFIC AREA PLANS 573000 570000 TAS-\$.2.0 TAS-S.2.0 **TAS-S.2.0 TAS-S.2.0** C 571000 572000 **TAS-S2.0** Legend On-Site Waste Water Management Specific Area Plan General Residential Central Business Major Tourism LPS Boundary Eaglehawk Neck/Taranna Port and Marine Inner Residential Commercial Property Parcels Specific Area Plan Low Density Residential Light Industrial Utilities Rural Living General Industrial Community Purpose Coordinate System: GDA 1994 MGA Zone 55 Base data from theLIST, © State of Tasmania Village Rural Recreation Land title data current as of 27/08/2020 Urban Mixed Use Open Space Agriculture Disclaimer: Before taking any action based on Future Urban data shown on this map, it should first be verified Local Business Landscape Conservation with the relevant council. General Business **Environmental Management** Particular Purpose Date: 17/10/2020 Doc. Version: 0

TASMAN LOCAL PROVISIONS SCHEDULE - SPECIFIC AREA PLANS 574000 C **TAS-S.2.0 TAS-S.2.0** TAS-S.2.0 **TAS-S.2.0** TAS-S.2.0 C 574000 575000 576000 577000 578000 **TAS-S2.0** Legend On-Site Waste Water Management Specific Area Plan General Residential Central Business Major Tourism LPS Boundary **Eaglehawk Neck/Penzance** Port and Marine Inner Residential Commercial Property Parcels Specific Area Plan Low Density Residential Light Industrial Utilities Rural Living General Industrial Community Purpose Coordinate System: GDA 1994 MGA Zone 55 Base data from theLIST, © State of Tasmania Village Rural Recreation Land title data current as of 27/08/2020 Urban Mixed Use Open Space Agriculture Disclaimer: Before taking any action based on Future Urban data shown on this map, it should first be verified Local Business Landscape Conservation

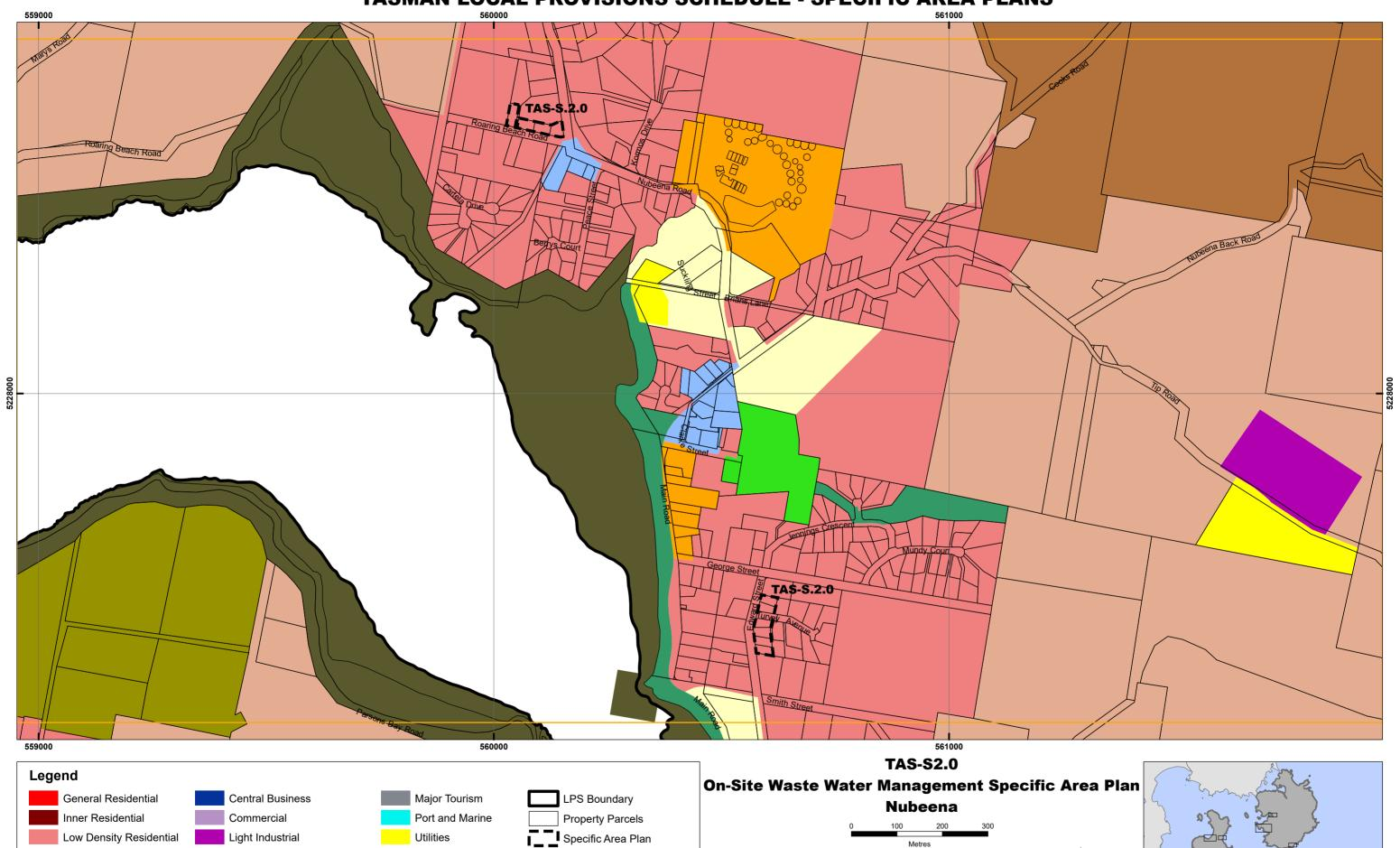
General Business

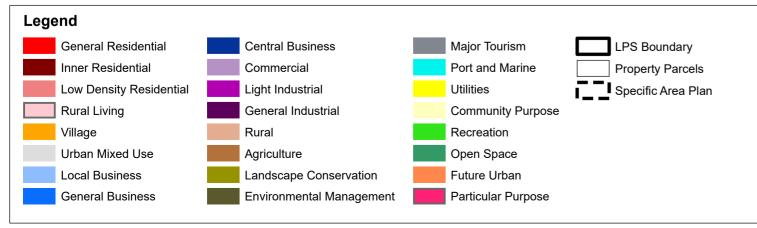
Environmental Management

Particular Purpose

with the relevant council.

Date: 17/10/2020 Doc. Version: 0







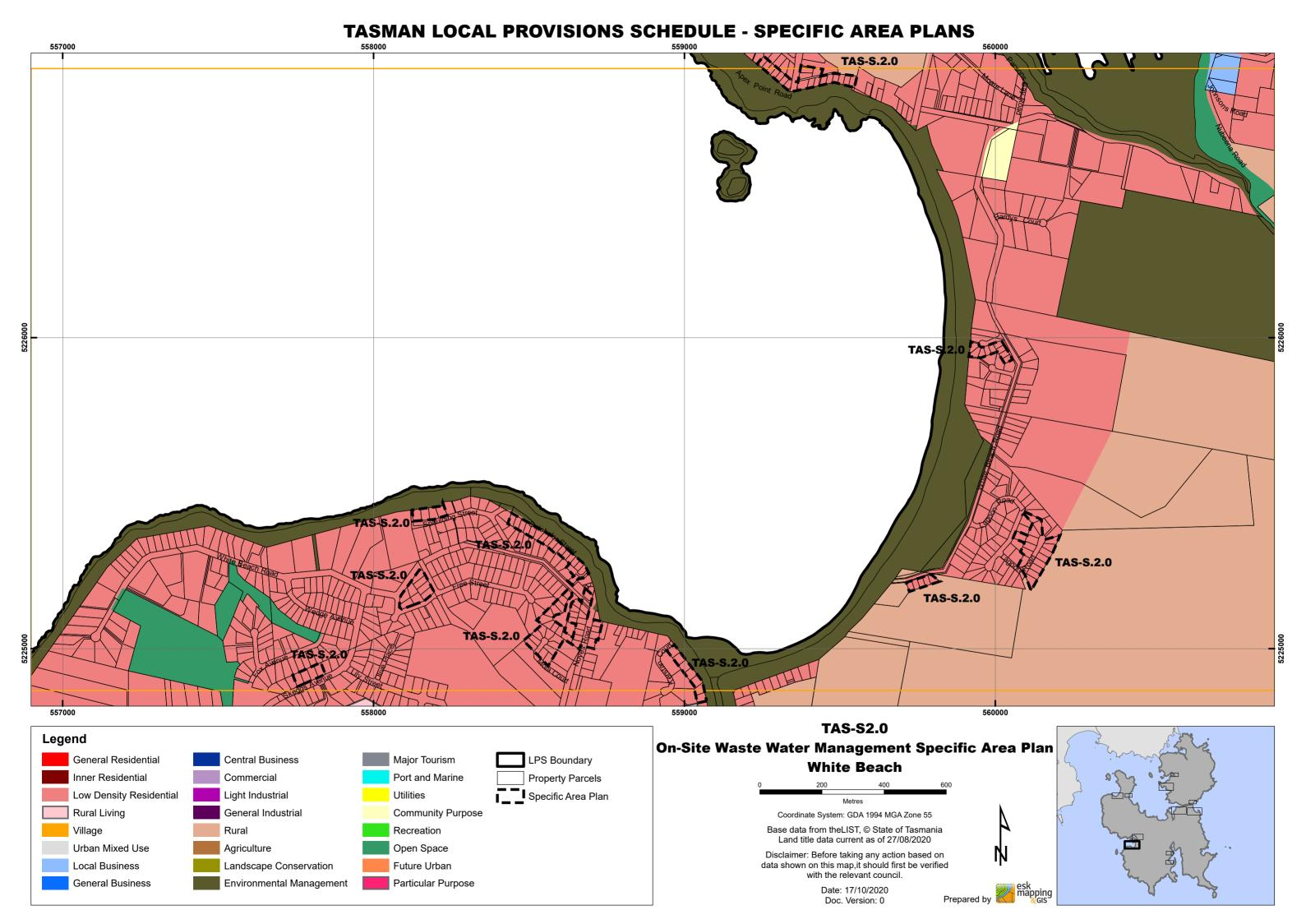
Base data from the LIST, © State of Tasmania Land title data current as of 27/08/2020

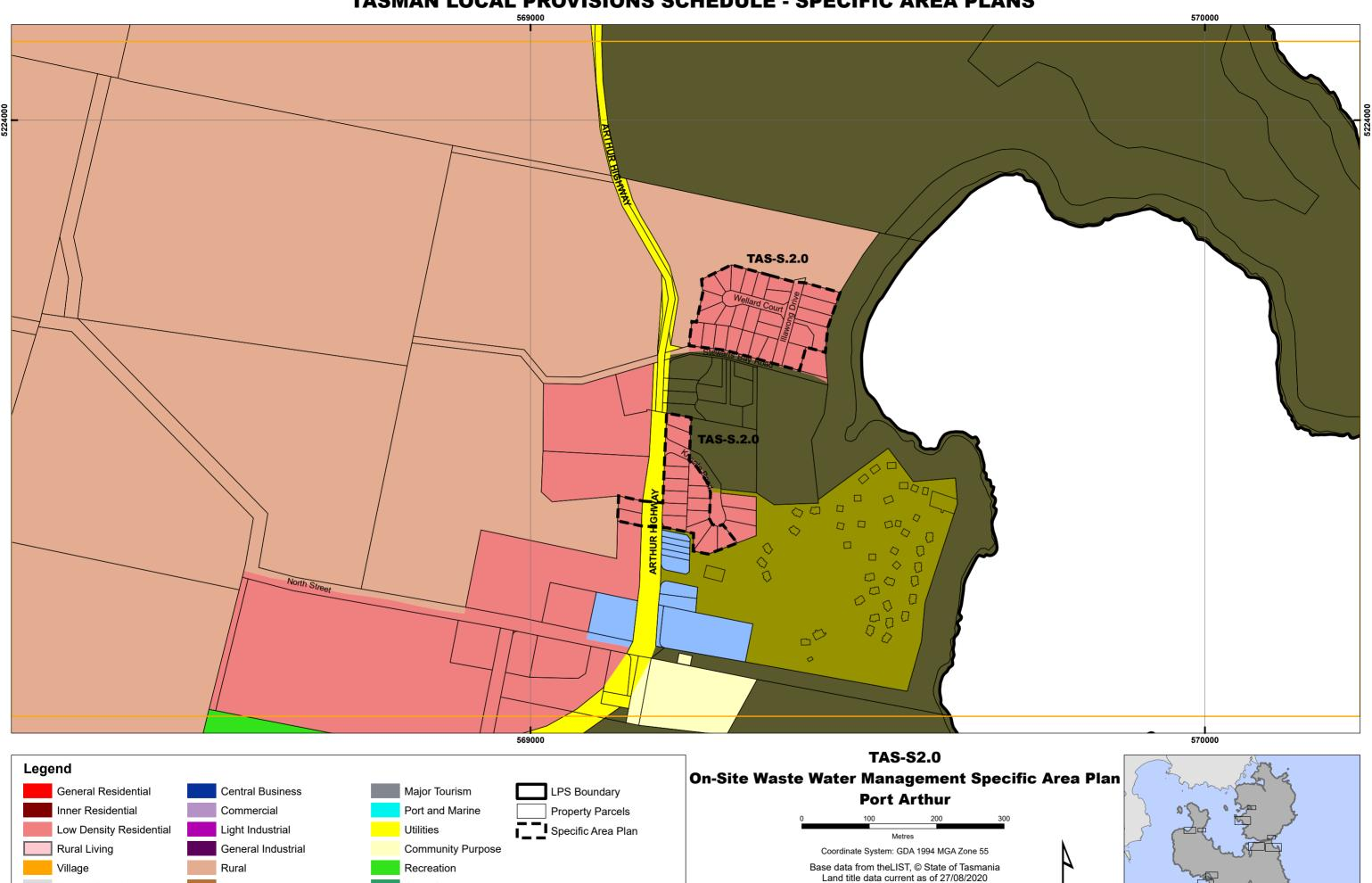
Disclaimer: Before taking any action based on data shown on this map,it should first be verified with the relevant council.

> Date: 17/10/2020 Doc. Version: 0









Disclaimer: Before taking any action based on

data shown on this map, it should first be verified

with the relevant council.

Date: 17/10/2020 Doc. Version: 0

Urban Mixed Use

General Business

Local Business

Agriculture

Landscape Conservation

Environmental Management

Open Space

Future Urban

Particular Purpose

