

Tasmanian Planning Scheme - Specific Area Plan: Northern Midlands Local Provisions Schedule

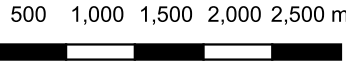


Legend

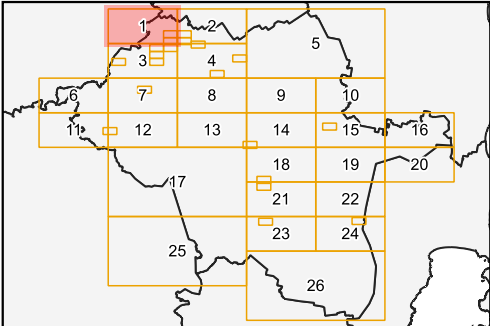
- Specific Area Plans
- Cadastral parcels



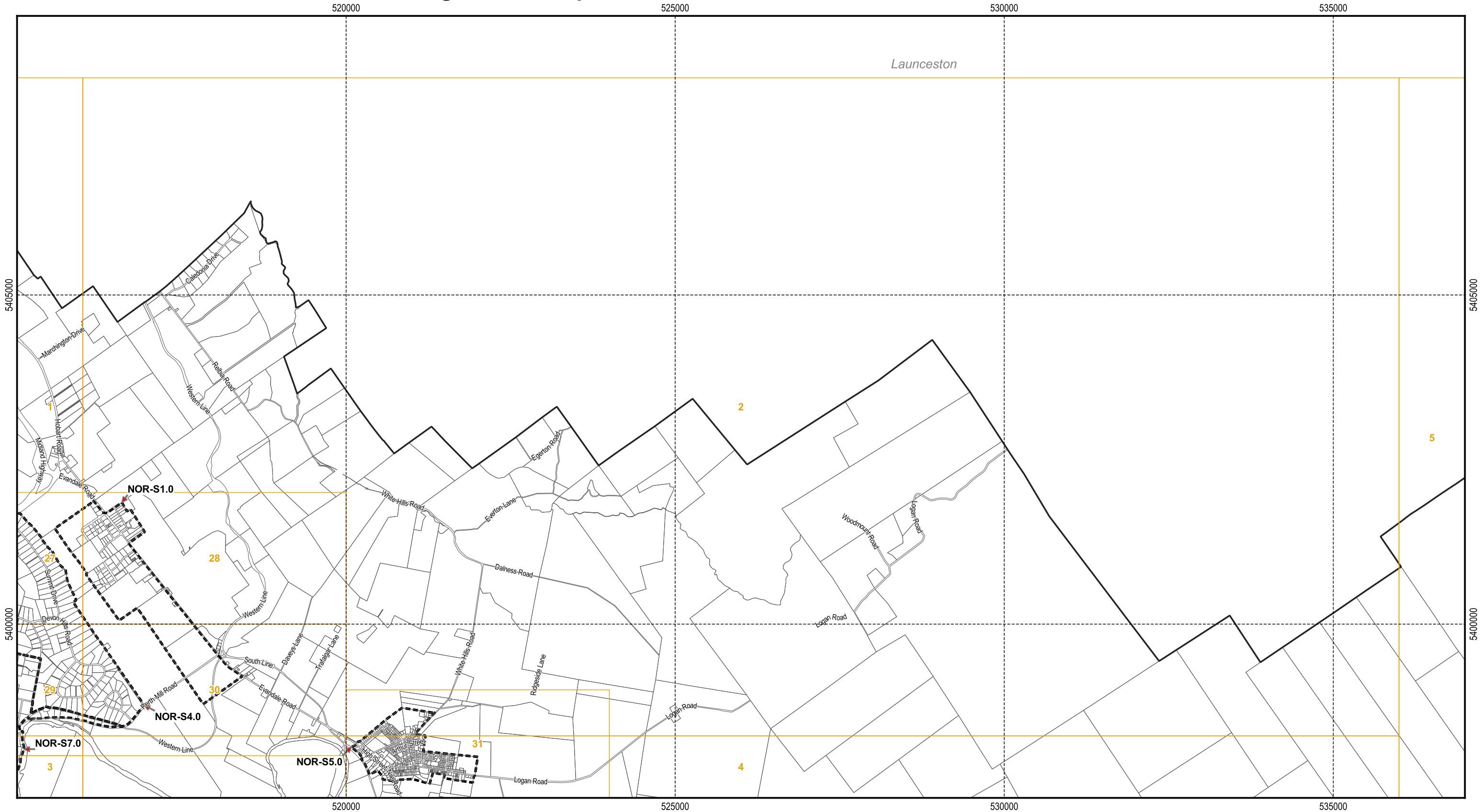
Map 1 of 46



Scale: 1:55,000 when printed at A3
Coordinate system: GDA94 MGA Zone 55
Planning data from Northern Midlands Council
Base topographic data from the LIST © State of Tasmania
Print Date: 20/09/2021 Cadastre Date: 11/06/2021



Tasmanian Planning Scheme - Specific Area Plan: Northern Midlands Local Provisions Schedule



Legend

Specific Area Plans

Cadastral parcels

Map 2 of 46

500

1,000

1,500

2,000

2,500 m

Scale: 1:55,000 when printed at A3
Coordinate system: GDA94 MGA Zone 55
Planning data from Northern Midlands Council
Base topographic data from the LIST © State of Tasmania
Print Date: 20/09/2021 Cadastre Date: 11/06/2021

Tasmanian Planning Scheme - Specific Area Plan: Northern Midlands Local Provisions Schedule



Legend

Specific Area Plans Cadastral parcels

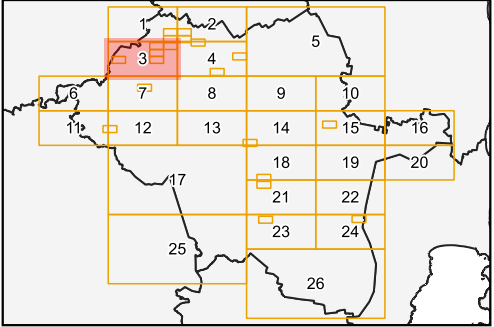


Map 3 of 46

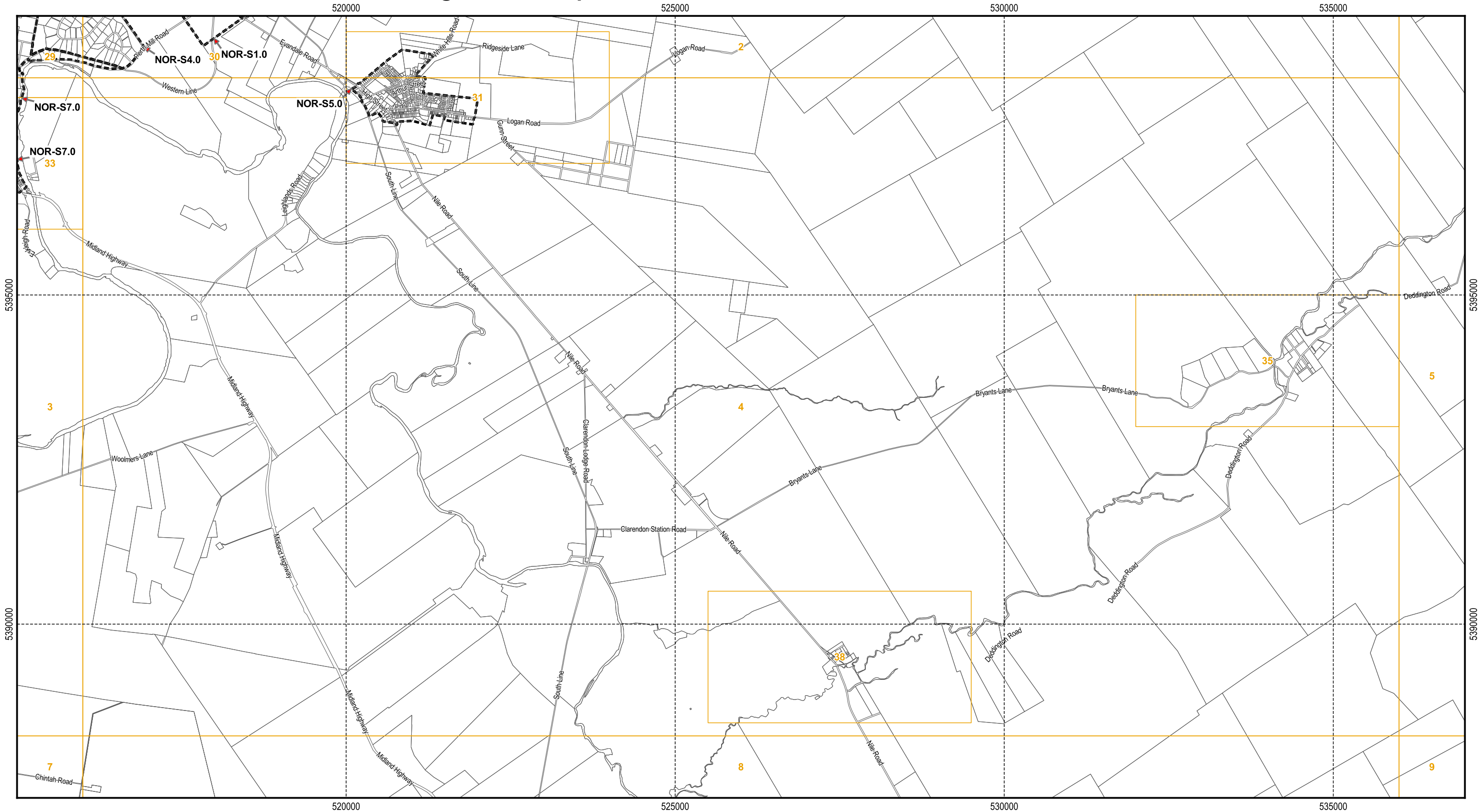
500 1,000 1,500 2,000 2,500 m



Scale: 1:55,000 when printed at A3
Coordinate system: GDA94 MGA Zone 55
Planning data from Northern Midlands Council
Base topographic data from the LIST © State of Tasmania
Print Date: 20/09/2021 Cadastre Date: 11/06/2021



Tasmanian Planning Scheme - Specific Area Plan: Northern Midlands Local Provisions Schedule



Legend

Specific Area Plans

Cadastral parcels

Map 4 of 46

500

1,000

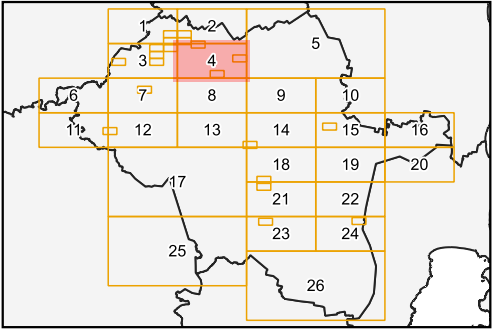
1,500

2,000

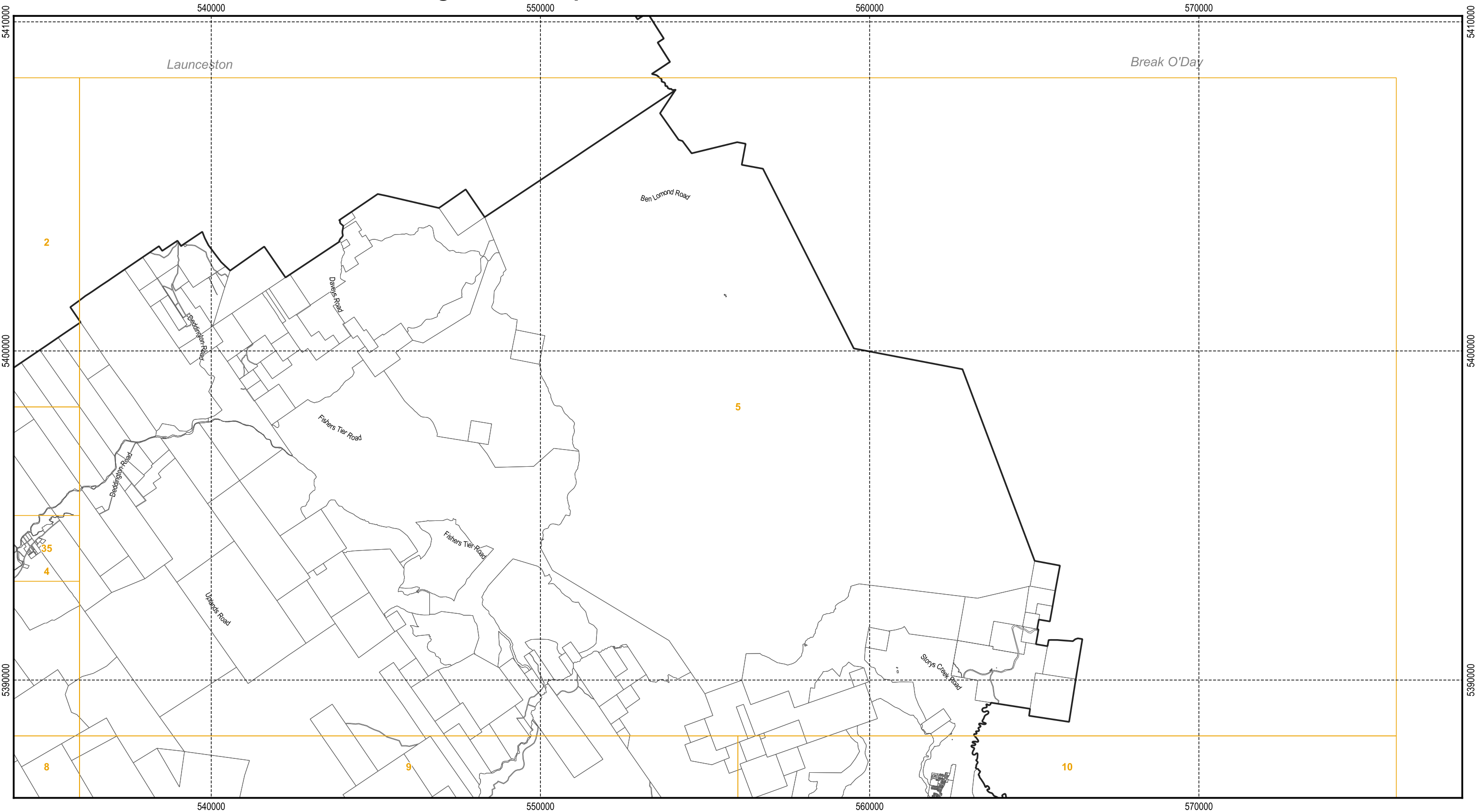
2,500 m

NORTHERN
MIDLANDS
COUNCIL

Scale: 1:55,000 when printed at A3
Coordinate system: GDA94 MGA Zone 55
Planning data from Northern Midlands Council
Base topographic data from the LIST © State of Tasmania
Print Date: 20/09/2021 Cadastre Date: 11/06/2021



Tasmanian Planning Scheme - Specific Area Plan: Northern Midlands Local Provisions Schedule



Legend

Specific Area Plans

Cadastral parcels

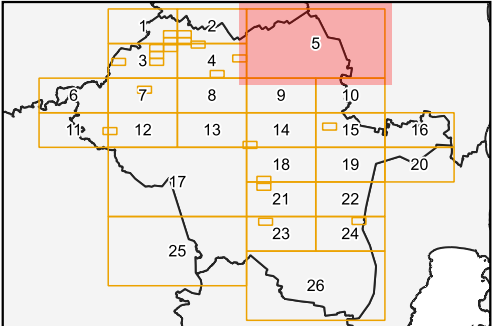
N

Map 5 of 46

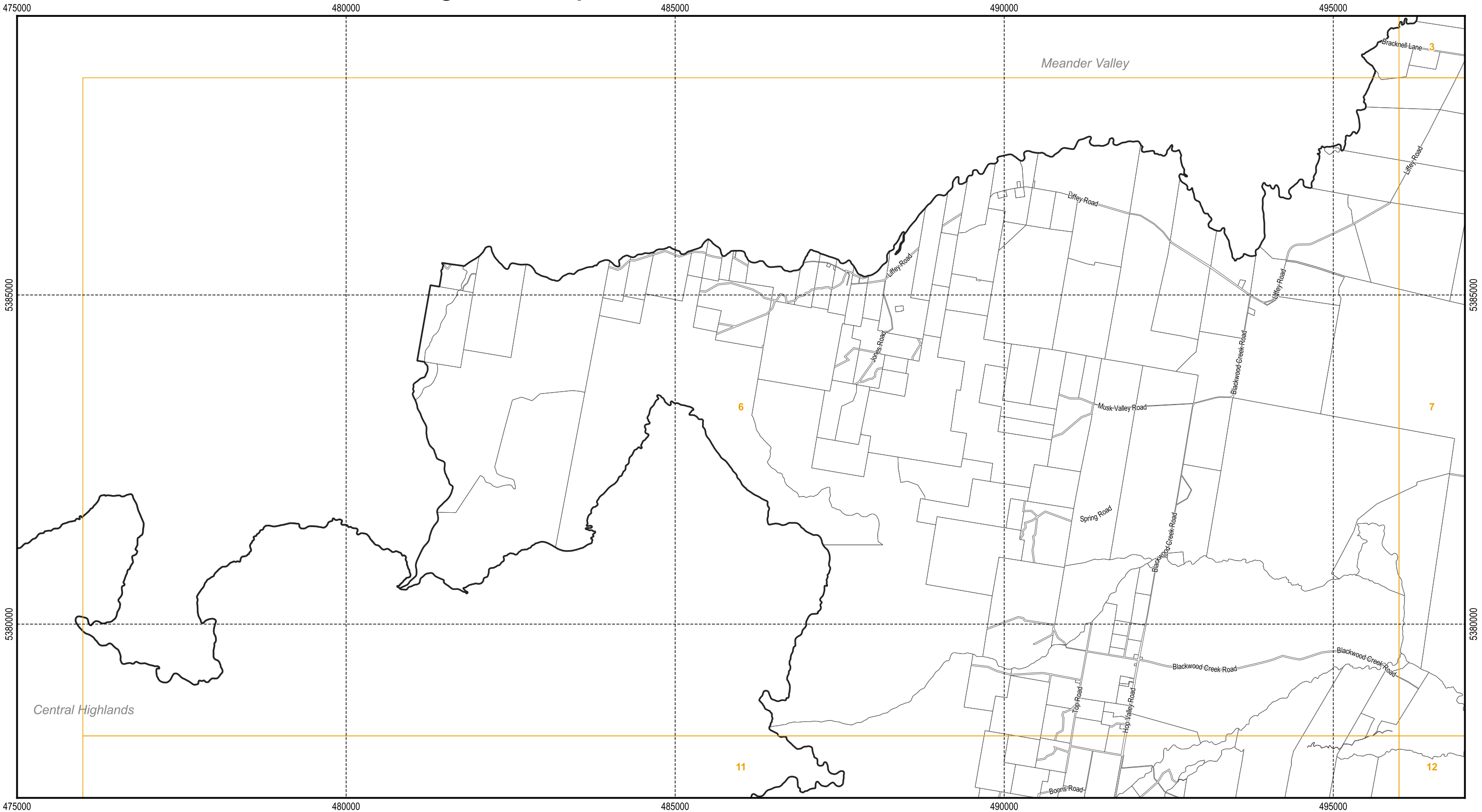
1,000 2,000 3,000 4,000 5,000 m

NORTHERN
MIDLANDS
COUNCIL

Scale: 1:110,000 when printed at A3
Coordinate system: GDA94 MGA Zone 55
Planning data from Northern Midlands Council
Base topographic data from the LIST © State of Tasmania
Print Date: 20/09/2021 Cadastre Date: 11/06/2021



Tasmanian Planning Scheme - Specific Area Plan: Northern Midlands Local Provisions Schedule



Legend

Specific Area Plans

Cadastral parcels

Map 6 of 46

500

1,000

1,500

2,000

2,500 m

Scale: 1:55,000 when printed at A3
Coordinate system: GDA94 MGA Zone 55
Planning data from Northern Midlands Council
Base topographic data from the LIST © State of Tasmania
Print Date: 20/09/2021 Cadastre Date: 11/06/2021

Tasmanian Planning Scheme - Specific Area Plan: Northern Midlands Local Provisions Schedule



Legend

Specific Area Plans

Cadastral parcels

N

Map 7 of 46

500

1,000

1,500

2,000

2,500 m

NORTHERN MIDLANDS COUNCIL

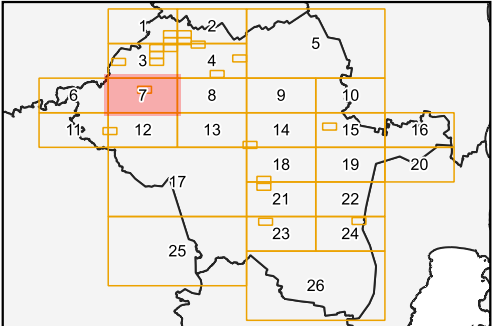
Scale: 1:55,000 when printed at A3

Coordinate system: GDA94 MGA Zone 55

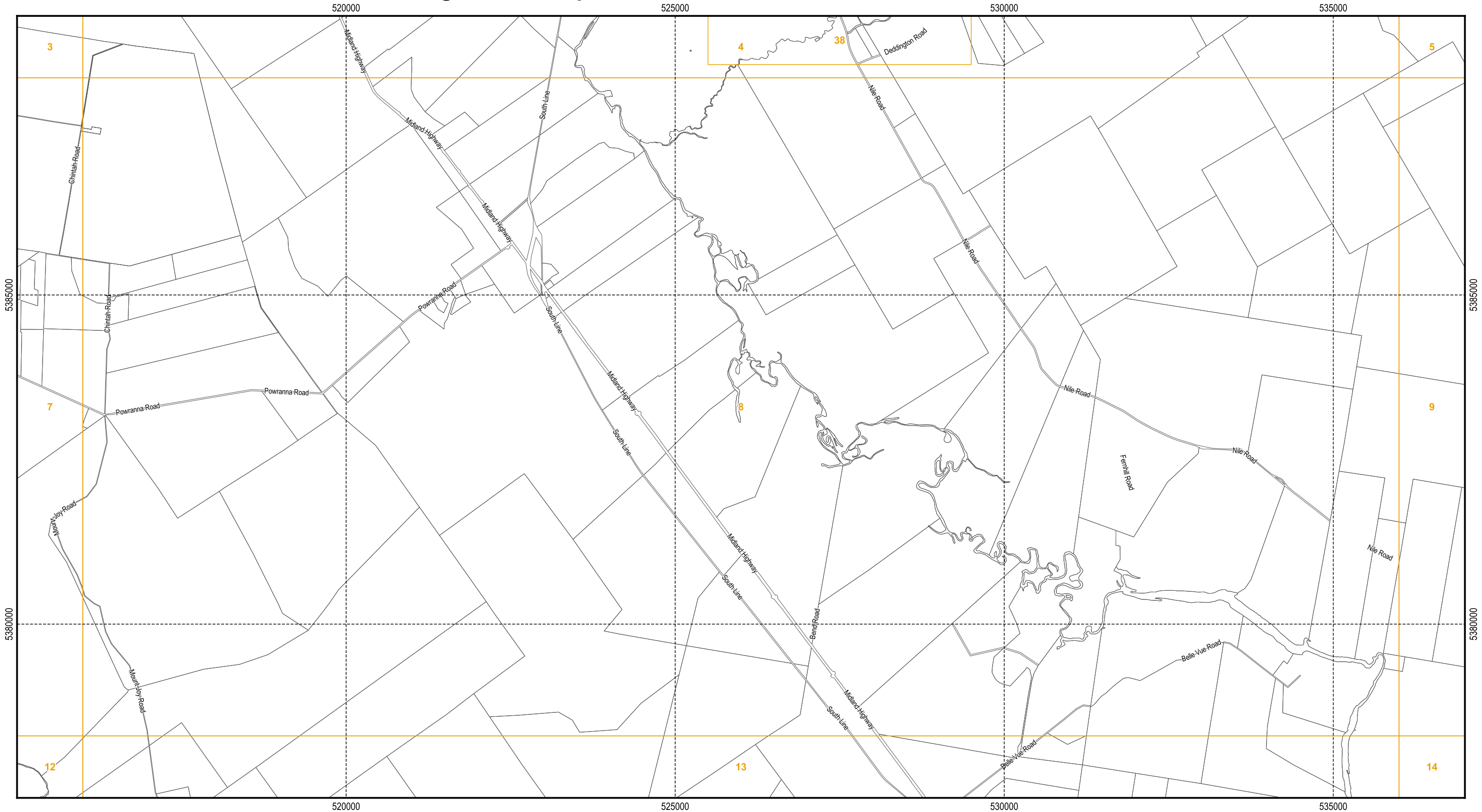
Planning data from Northern Midlands Council

Base topographic data from the LIST © State of Tasmania



Print Date: 20/09/2021 Cadastre Date: 11/06/2021



Tasmanian Planning Scheme - Specific Area Plan: Northern Midlands Local Provisions Schedule



Legend

 Specific Area Plans  Cadastral parcels

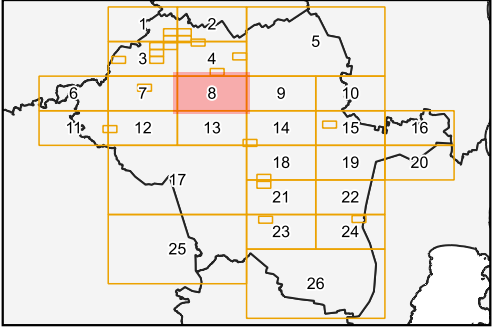


Map 8 of 46

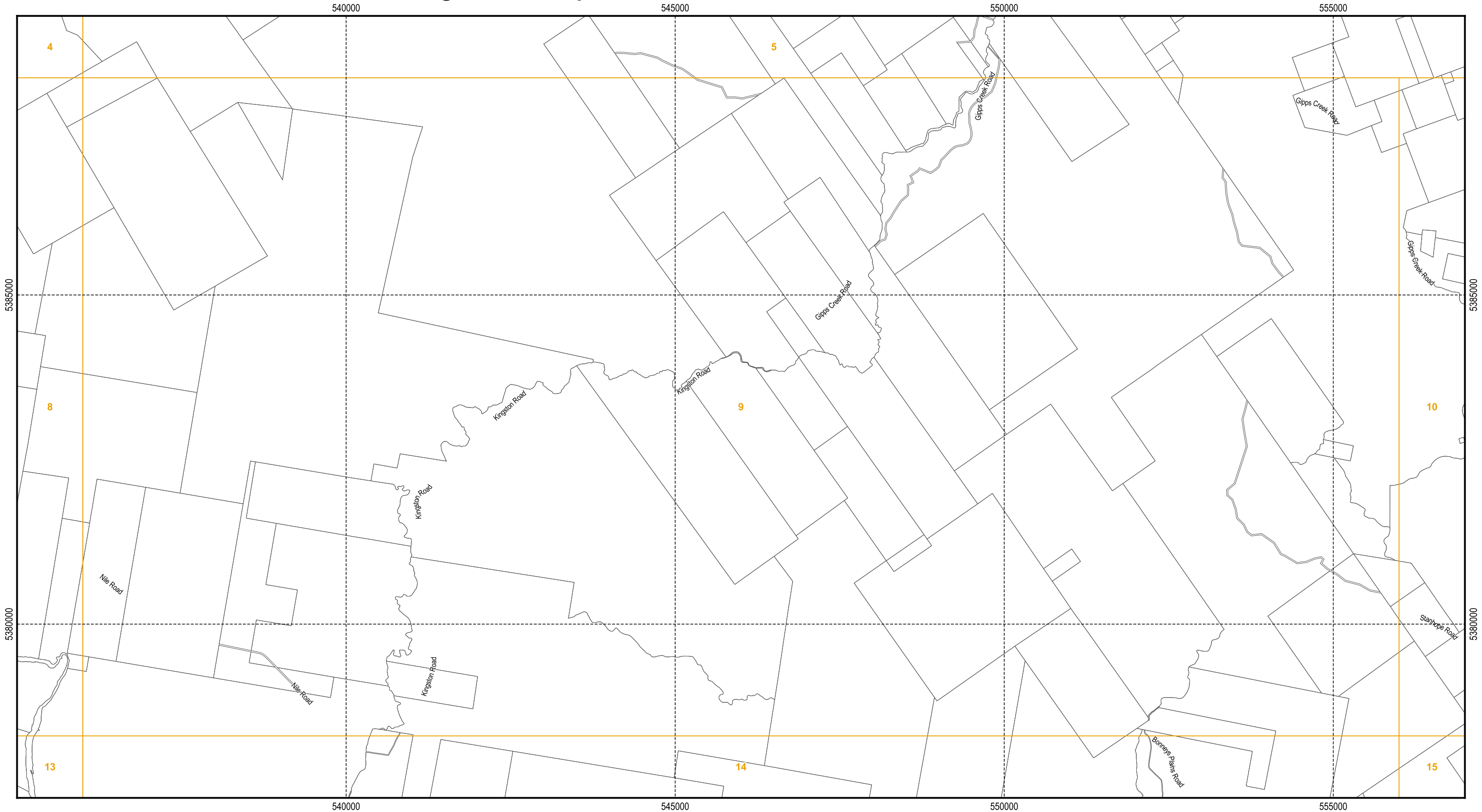
500 1,000 1,500 2,000 2,500 m




Scale: 1:55,000 when printed at A3
Coordinate system: GDA94 MGA Zone 55
Planning data from Northern Midlands Council
Base topographic data from the LIST © State of Tasmania
Print Date: 20/09/2021 Cadastre Date: 11/06/2021




Tasmanian Planning Scheme - Specific Area Plan: Northern Midlands Local Provisions Schedule



Legend

 Specific Area Plans

 Cadastral parcels



Map 9 of 46

500 1,000 1,500 2,000 2,500 m



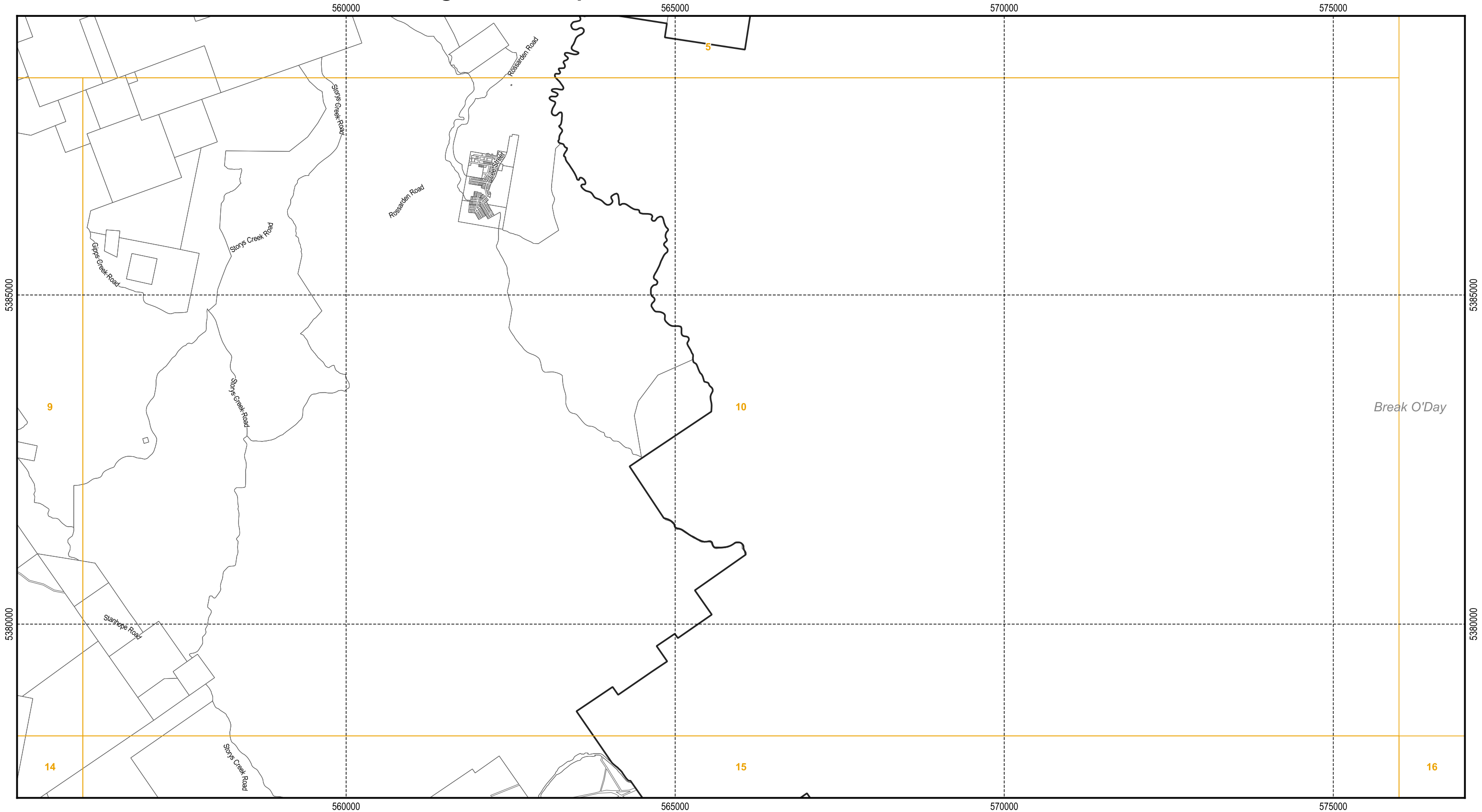


NORTHERN
MIDLANDS
COUNCIL

Scale: 1:55,000 when printed at A3
Coordinate system: GDA94 MGA Zone 55
Planning data from Northern Midlands Council
Base topographic data from the LIST © State of Tasmania
Print Date: 20/09/2021 Cadastre Date: 11/06/2021



Tasmanian Planning Scheme - Specific Area Plan: Northern Midlands Local Provisions Schedule



Legend

Specific Area Plans

Cadastral parcels

N

Map 10 of 46

5001,0001,5002,0002,500

Scale: 1:55,000 when printed at A3

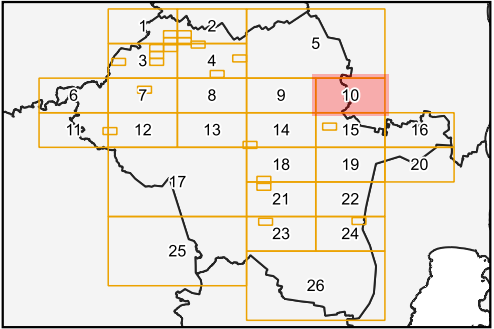
Coordinate system: GDA94 MGA Zone 55

Planning data from Northern Midlands Council

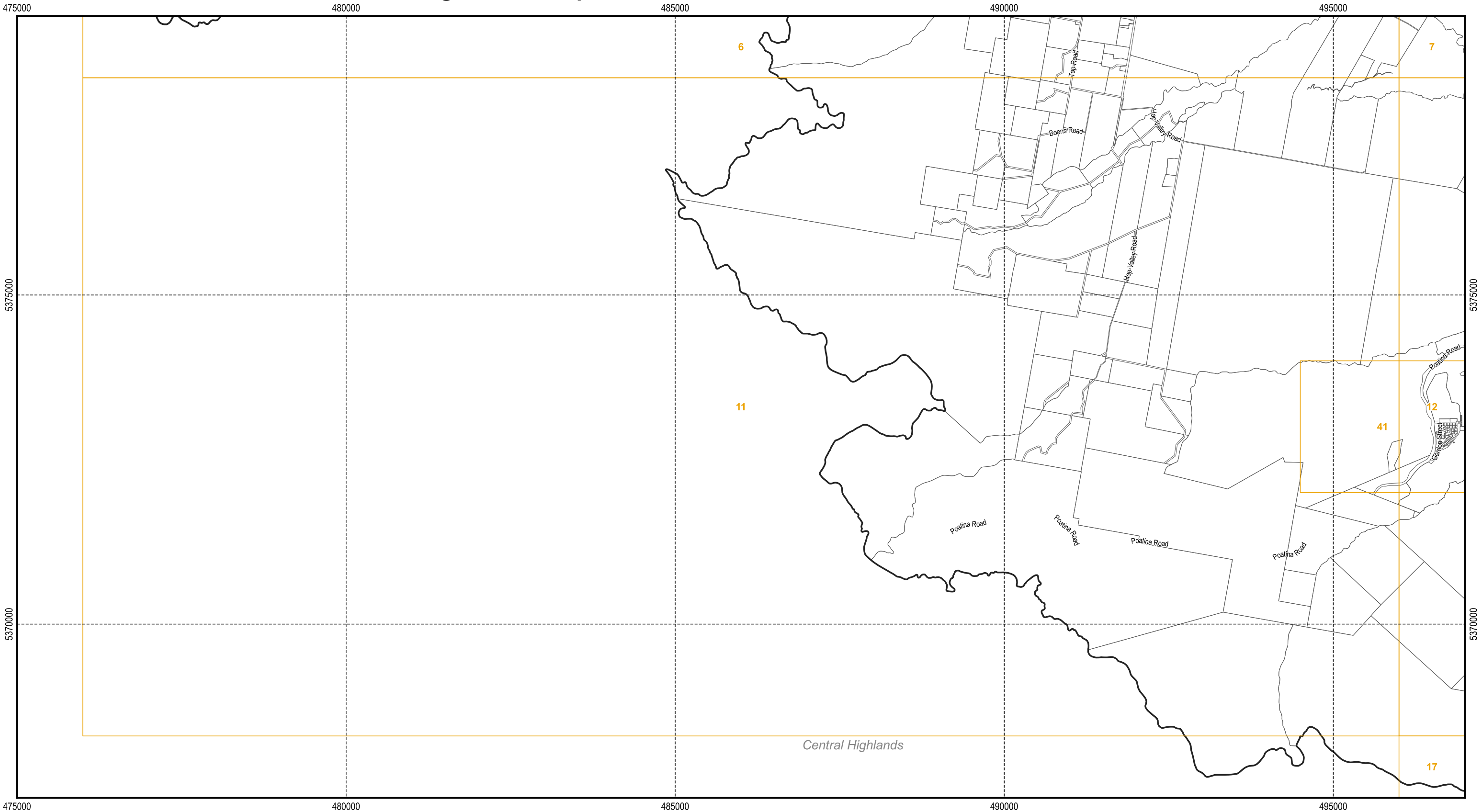
Base topographic data from the LIST © State of Tasmania

Print Date: 20/09/2021 Cadastre Date: 11/06/2021

NORTHERN MIDLANDS COUNCIL



Tasmanian Planning Scheme - Specific Area Plan: Northern Midlands Local Provisions Schedule



Legend

Specific Area Plans

Cadastral parcels

Map 11 of 46

500

1,000

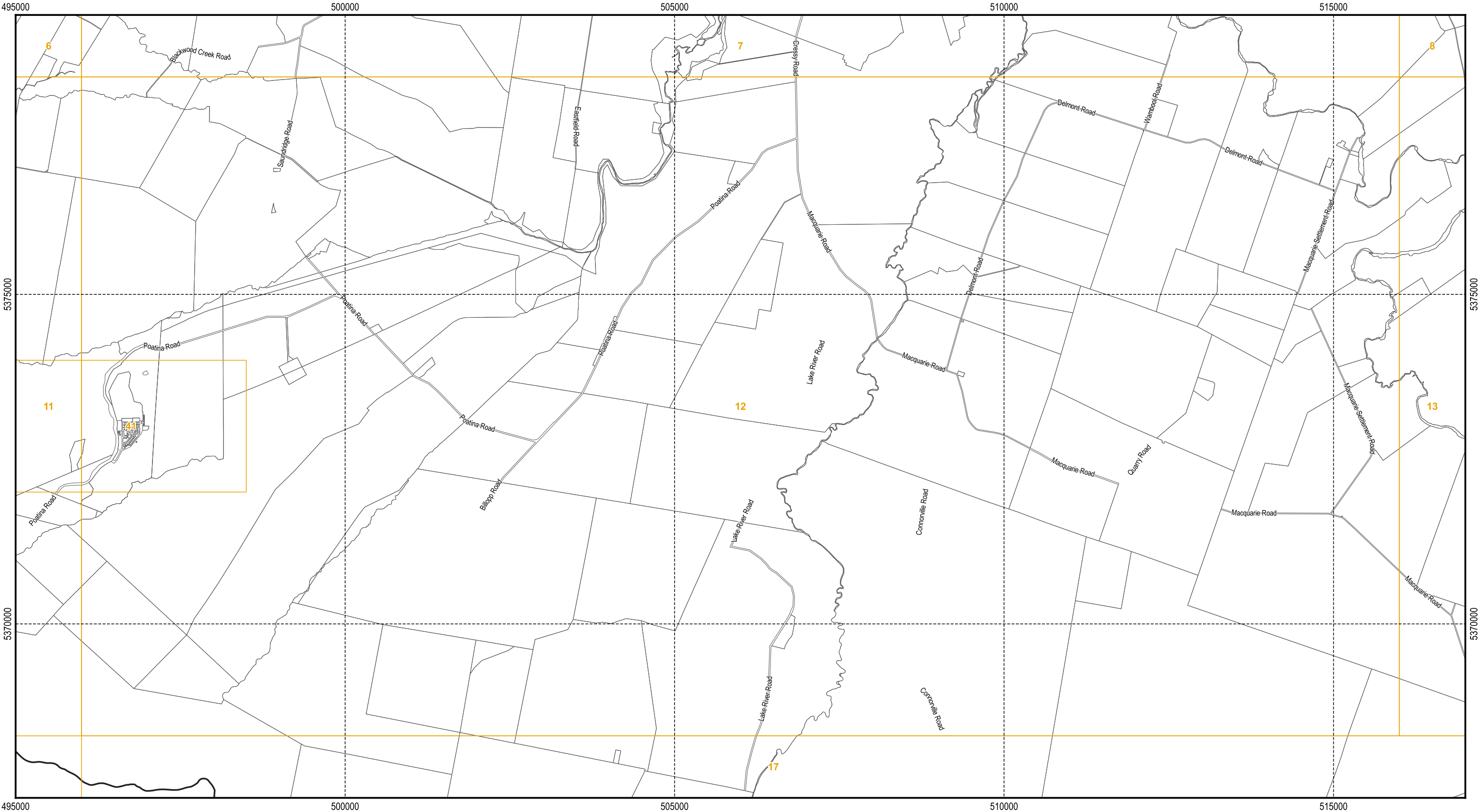
1,500

2,000

2,500 m

Scale: 1:55,000 when printed at A3
Coordinate system: GDA94 MGA Zone 55
Planning data from Northern Midlands Council
Base topographic data from the LIST © State of Tasmania
Print Date: 20/09/2021 Cadastre Date: 11/06/2021

Tasmanian Planning Scheme - Specific Area Plan: Northern Midlands Local Provisions Schedule



Legend

Specific Area Plans Cadastral parcels

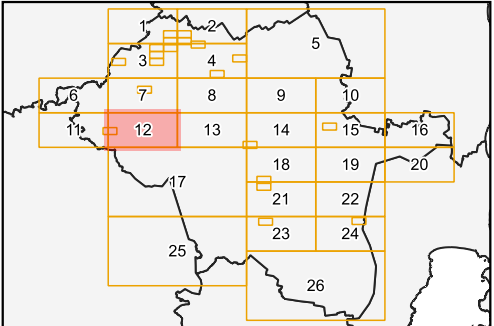


Map 12 of 46

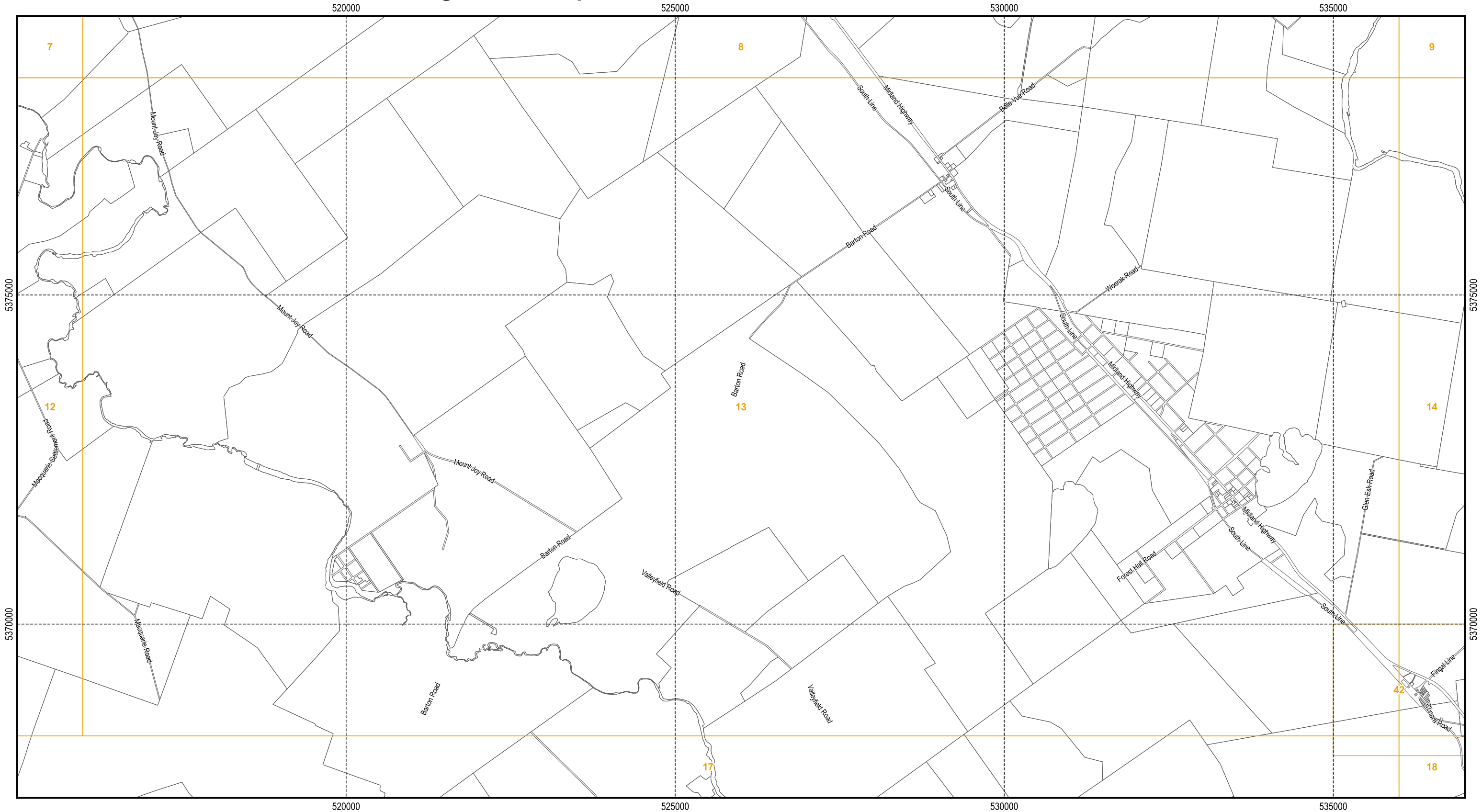
500 1,000 1,500 2,000 2,500 m



Scale: 1:55,000 when printed at A3
Coordinate system: GDA94 MGA Zone 55
Planning data from Northern Midlands Council
Base topographic data from the LIST © State of Tasmania
Print Date: 20/09/2021 Cadastre Date: 11/06/2021



Tasmanian Planning Scheme - Specific Area Plan: Northern Midlands Local Provisions Schedule



Legend

Specific Area Plans Cadastral parcels

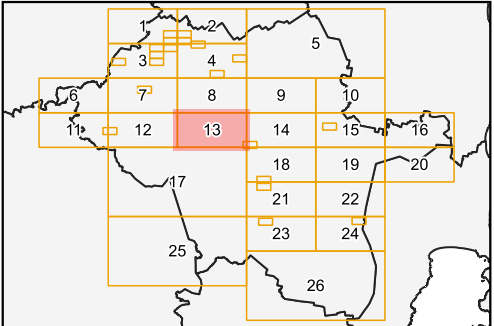


Map 13 of 46

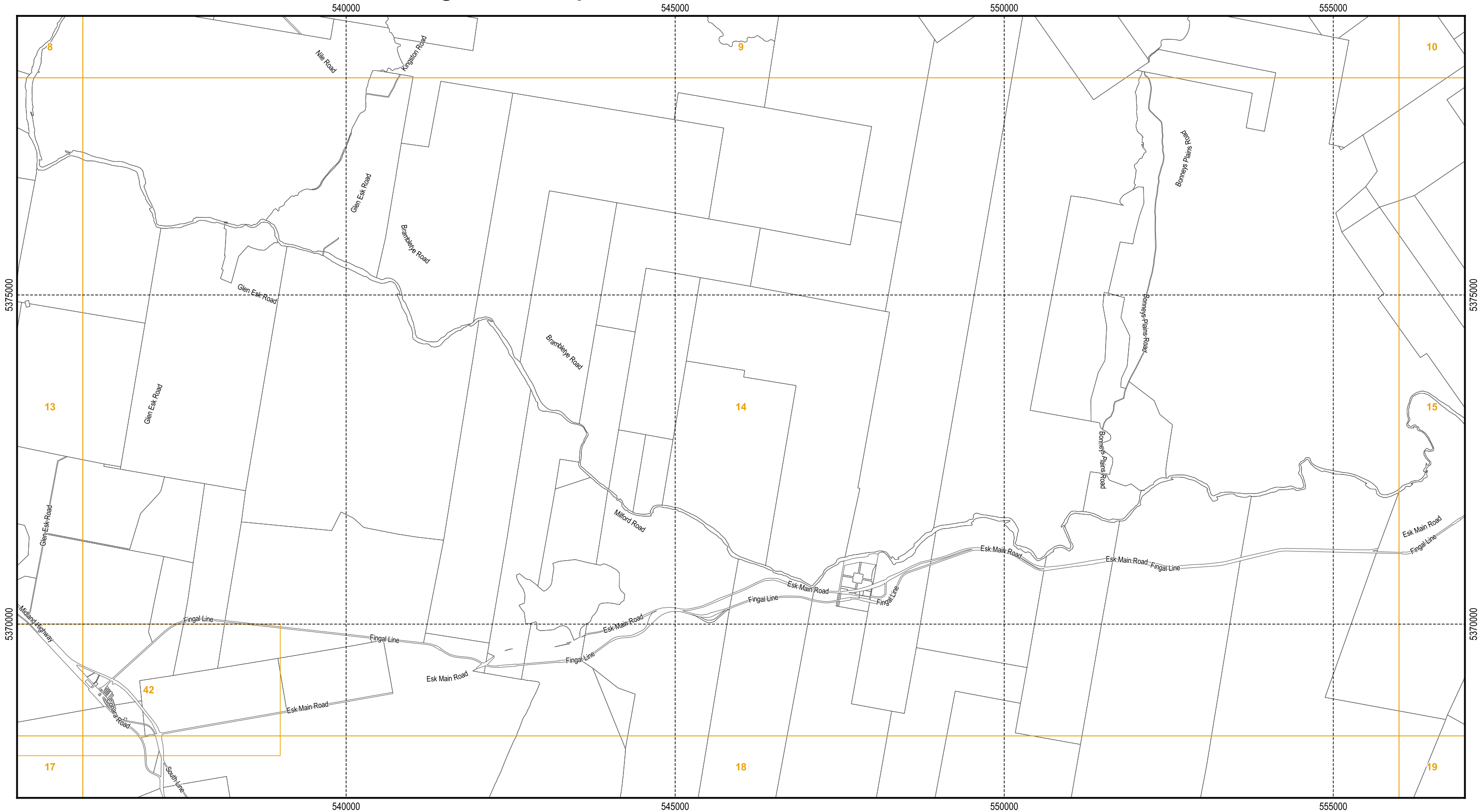
500 1,000 1,500 2,000 2,500 m



Scale: 1:55,000 when printed at A3
Coordinate system: GDA94 MGA Zone 55
Planning data from Northern Midlands Council
Base topographic data from the LIST © State of Tasmania
Print Date: 20/09/2021 Cadastre Date: 11/06/2021



Tasmanian Planning Scheme - Specific Area Plan: Northern Midlands Local Provisions Schedule



Legend

Specific Area Plans

Cadastral parcels

Map 14 of 46

500

1,000

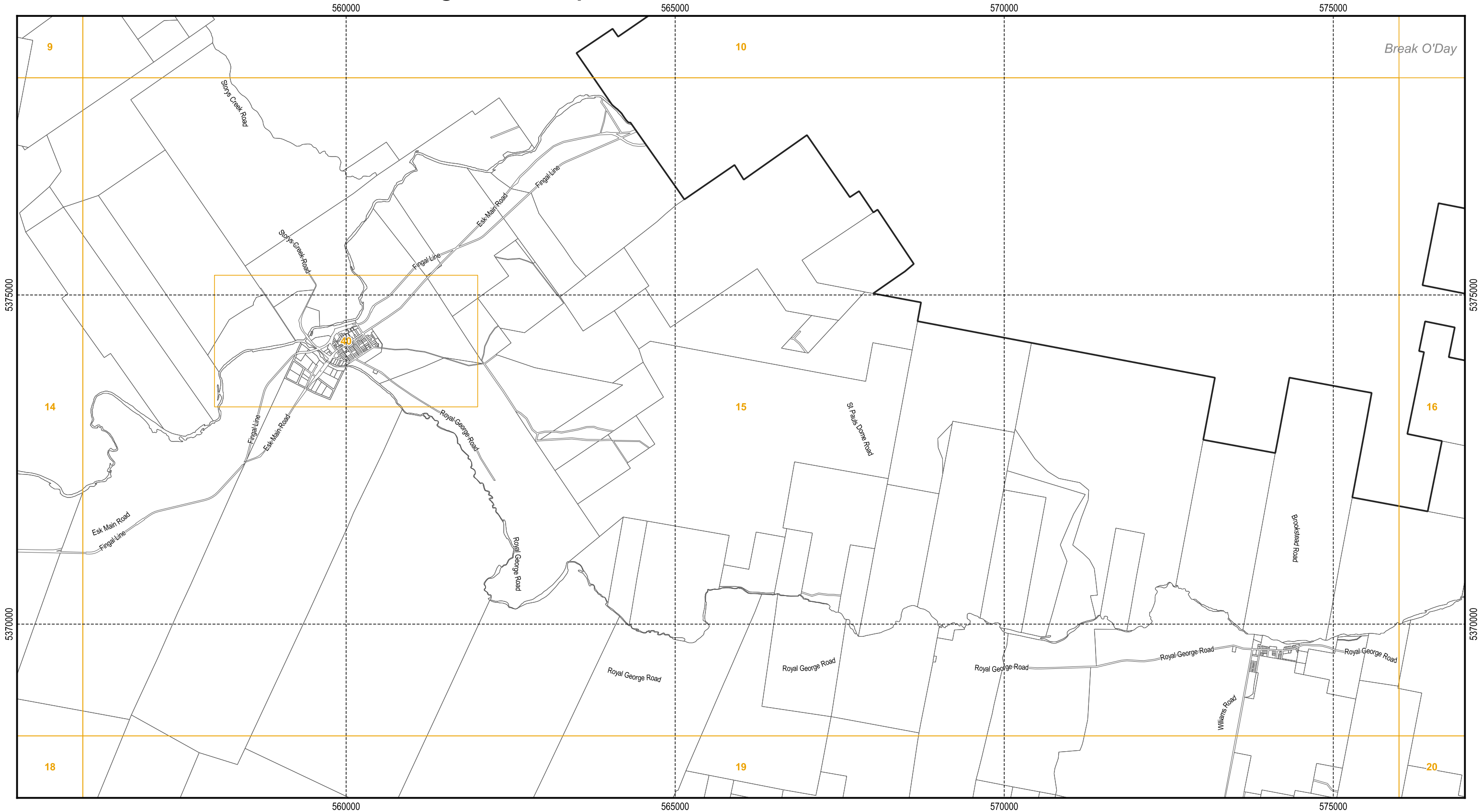
1,500

2,000

2,500 m

Scale: 1:55,000 when printed at A3
Coordinate system: GDA94 MGA Zone 55
Planning data from Northern Midlands Council
Base topographic data from the LIST © State of Tasmania
Print Date: 20/09/2021 Cadastre Date: 11/06/2021

Tasmanian Planning Scheme - Specific Area Plan: Northern Midlands Local Provisions Schedule



Legend

Specific Area Plans Cadastral parcels

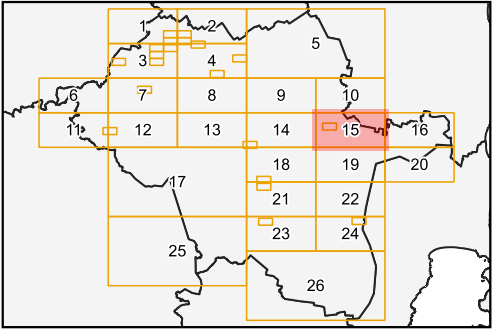


Map 15 of 46

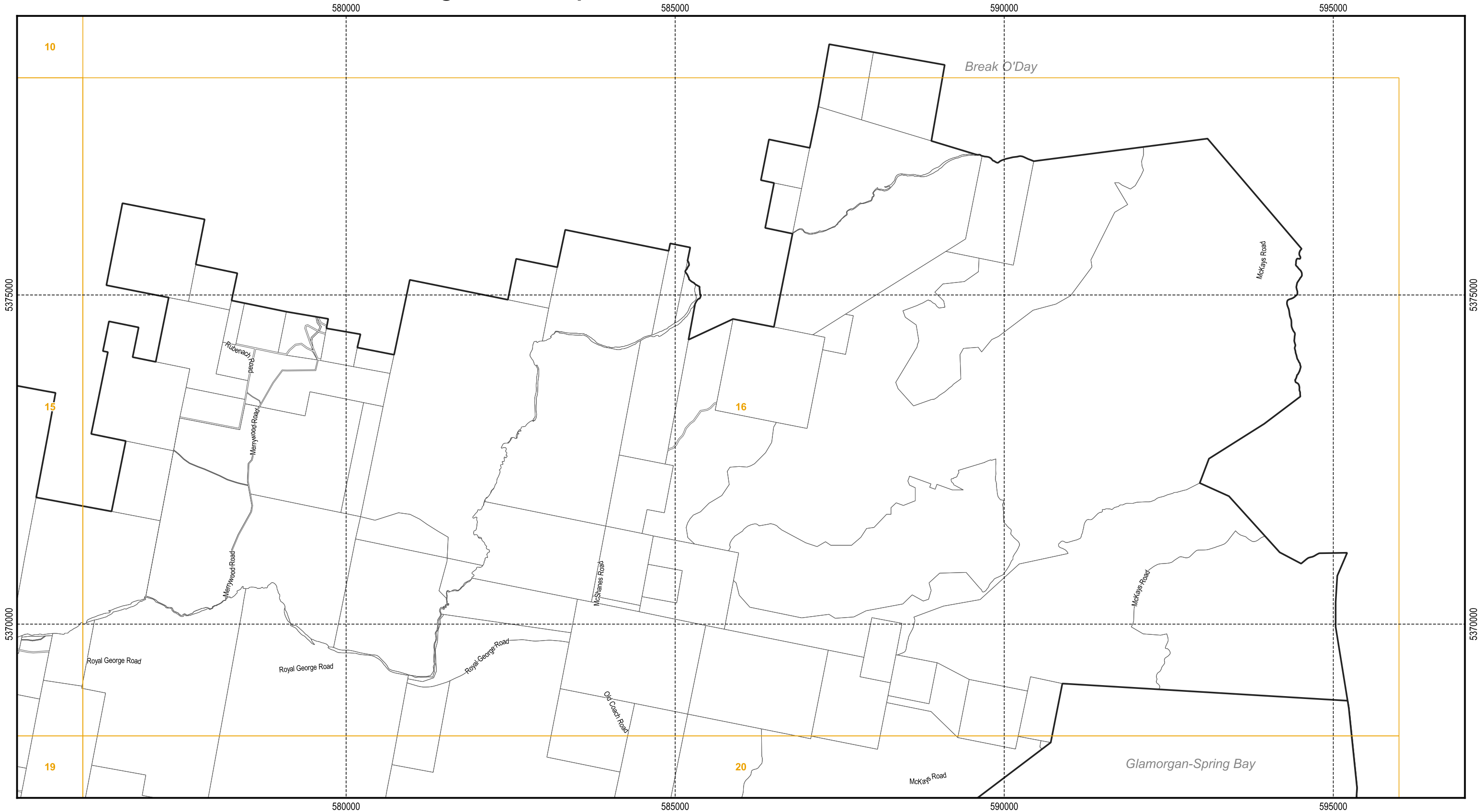
500 1,000 1,500 2,000 2,500 m



Scale: 1:55,000 when printed at A3
Coordinate system: GDA94 MGA Zone 55
Planning data from Northern Midlands Council
Base topographic data from the LIST © State of Tasmania
Print Date: 20/09/2021 Cadastre Date: 11/06/2021



Tasmanian Planning Scheme - Specific Area Plan: Northern Midlands Local Provisions Schedule



Legend

Specific Area Plans Cadastral parcels

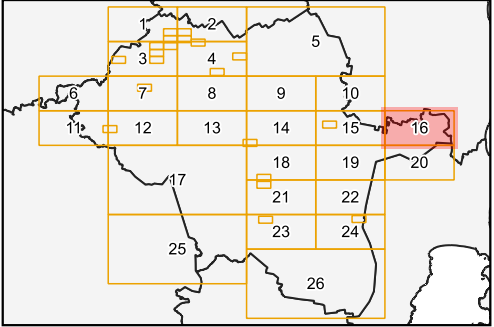


Map 16 of 46

500 1,000 1,500 2,000 2,500 m




Scale: 1:55,000 when printed at A3
Coordinate system: GDA94 MGA Zone 55
Planning data from Northern Midlands Council
Base topographic data from the LIST © State of Tasmania
Print Date: 20/09/2021 Cadastre Date: 11/06/2021




Tasmanian Planning Scheme - Specific Area Plan: Northern Midlands Local Provisions Schedule



Legend

 Specific Area Plans

 Cadastral parcels



Map 17 of 46

1,000

2,000

3,000

4,000

5,000 m



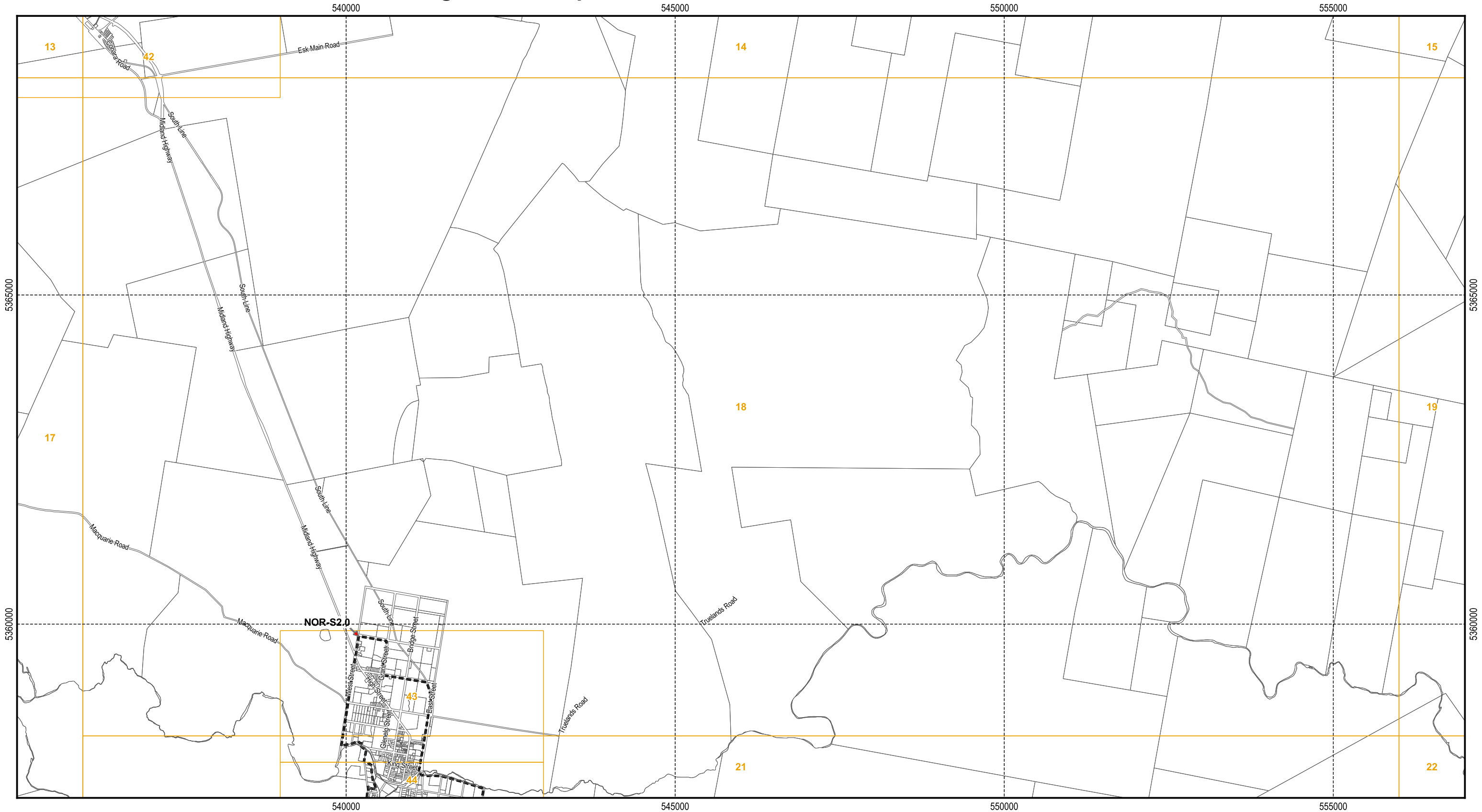


NORTHERN
MIDLANDS
COUNCIL

Scale: 1:110,000 when printed at A3
Coordinate system: GDA94 MGA Zone 55
Planning data from Northern Midlands Council
Base topographic data from the LIST © State of Tasmania
Print Date: 20/09/2021 Cadastre Date: 11/06/2021



Tasmanian Planning Scheme - Specific Area Plan: Northern Midlands Local Provisions Schedule



Legend

Specific Area Plans

Cadastral parcels

Map 18 of 46

500

1,000

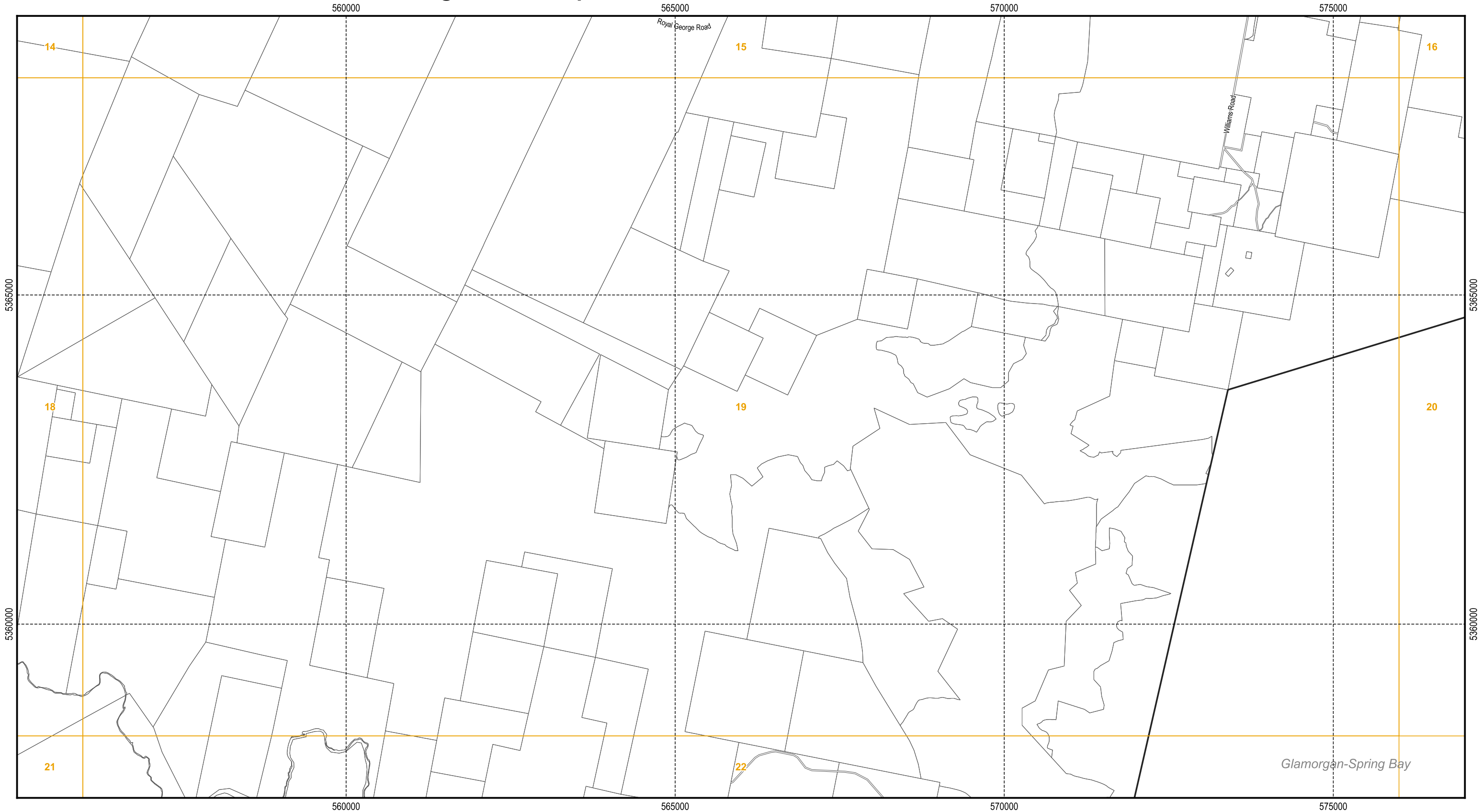
1,500

2,000


2,500 m


Scale: 1:55,000 when printed at A3
Coordinate system: GDA94 MGA Zone 55
Planning data from Northern Midlands Council
Base topographic data from the LIST © State of Tasmania
Print Date: 20/09/2021 Cadastre Date: 11/06/2021

Tasmanian Planning Scheme - Specific Area Plan: Northern Midlands Local Provisions Schedule



Legend

 Specific Area Plans

 Cadastral parcels



N

Map 19 of 46

500

1,000

1,500

2,000

2,500 m





NORTHERN
MIDLANDS
COUNCIL

Scale: 1:55,000 when printed at A3
Coordinate system: GDA94 MGA Zone 55
Planning data from Northern Midlands Council
Base topographic data from the LIST © State of Tasmania
Print Date: 20/09/2021 Cadastre Date: 11/06/2021



Tasmanian Planning Scheme - Specific Area Plan: Northern Midlands Local Provisions Schedule

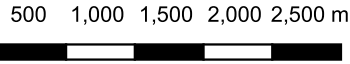


Legend

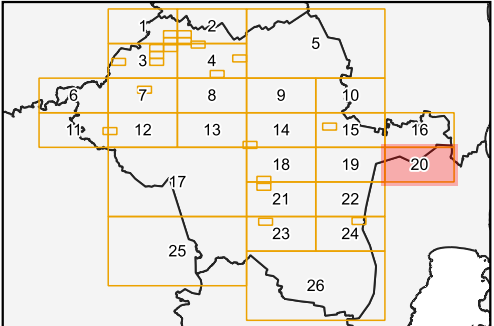
- Specific Area Plans
- Cadastral parcels



Map 20 of 46



Scale: 1:55,000 when printed at A3
Coordinate system: GDA94 MGA Zone 55
Planning data from Northern Midlands Council
Base topographic data from the LIST © State of Tasmania
Print Date: 20/09/2021 Cadastre Date: 11/06/2021



Tasmanian Planning Scheme - Specific Area Plan: Northern Midlands Local Provisions Schedule



Legend

Specific Area Plans

Cadastral parcels

N

Map 21 of 46

500

1,000

1,500

2,000

2,500 m

NORTHERN MIDLANDS COUNCIL

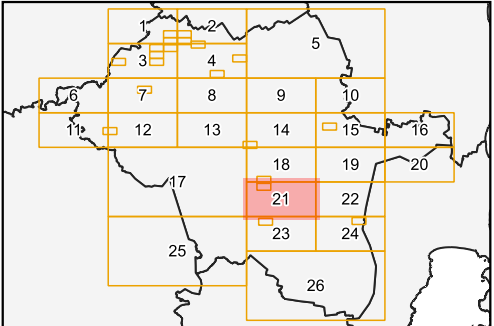
Scale: 1:55,000 when printed at A3

Coordinate system: GDA94 MGA Zone 55

Planning data from Northern Midlands Council

Base topographic data from the LIST © State of Tasmania


Print Date: 20/09/2021 Cadastre Date: 11/06/2021




Tasmanian Planning Scheme - Specific Area Plan: Northern Midlands Local Provisions Schedule



Legend

 Specific Area Plans

 Cadastral parcels



Map 22 of 46

500

1,000

1,500

2,000

2,500



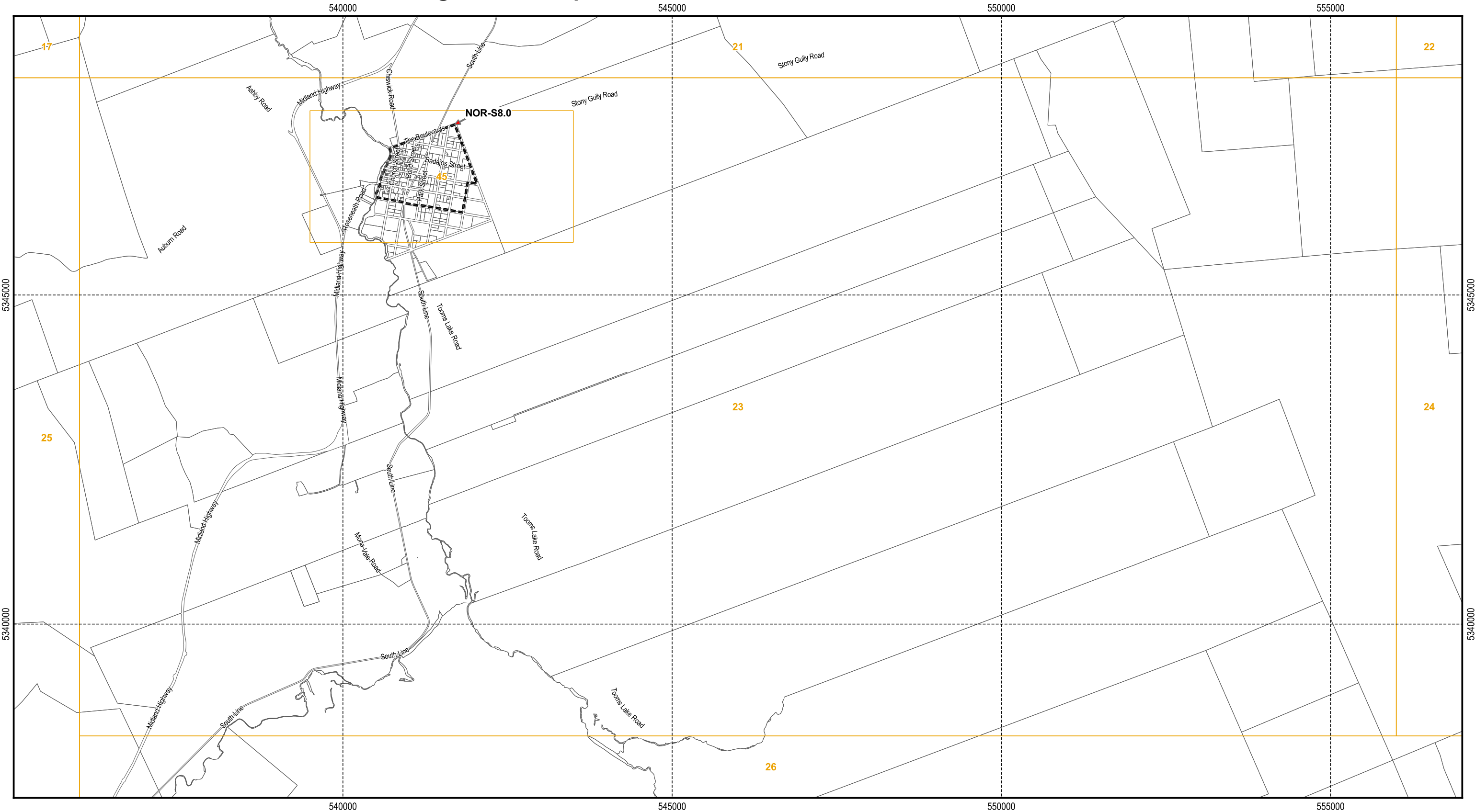


**NORTHERN
MIDLANDS
COUNCIL**



Scale: 1:55,000 when printed at A3
Coordinate system: GDA94 MGA Zone 55
Planning data from Northern Midlands Council
Base topographic data from the LIST © State of Tasmania
Print Date: 20/09/2021 Cadastre Date: 11/06/2021



Tasmanian Planning Scheme - Specific Area Plan: Northern Midlands Local Provisions Schedule

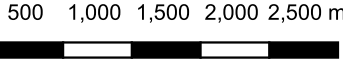


Legend

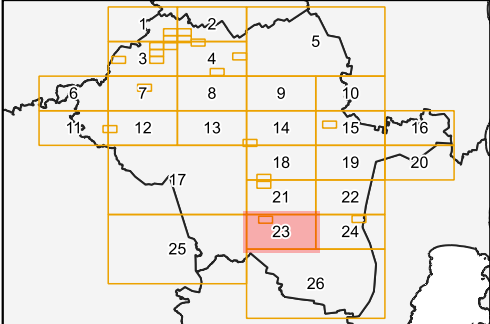
-  Specific Area Plans  Cadastral parcels



Map 23 of 46



Scale: 1:55,000 when printed at A3
Coordinate system: GDA94 MGA Zone 55
Planning data from Northern Midlands Council
Base topographic data from the LIST © State of Tasmania
Print Date: 20/09/2021 Cadastre Date: 11/06/2021



Tasmanian Planning Scheme - Specific Area Plan: Northern Midlands Local Provisions Schedule



Legend

Specific Area Plans Cadastral parcels

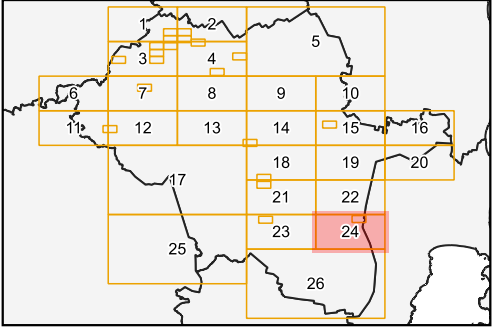


Map 24 of 46

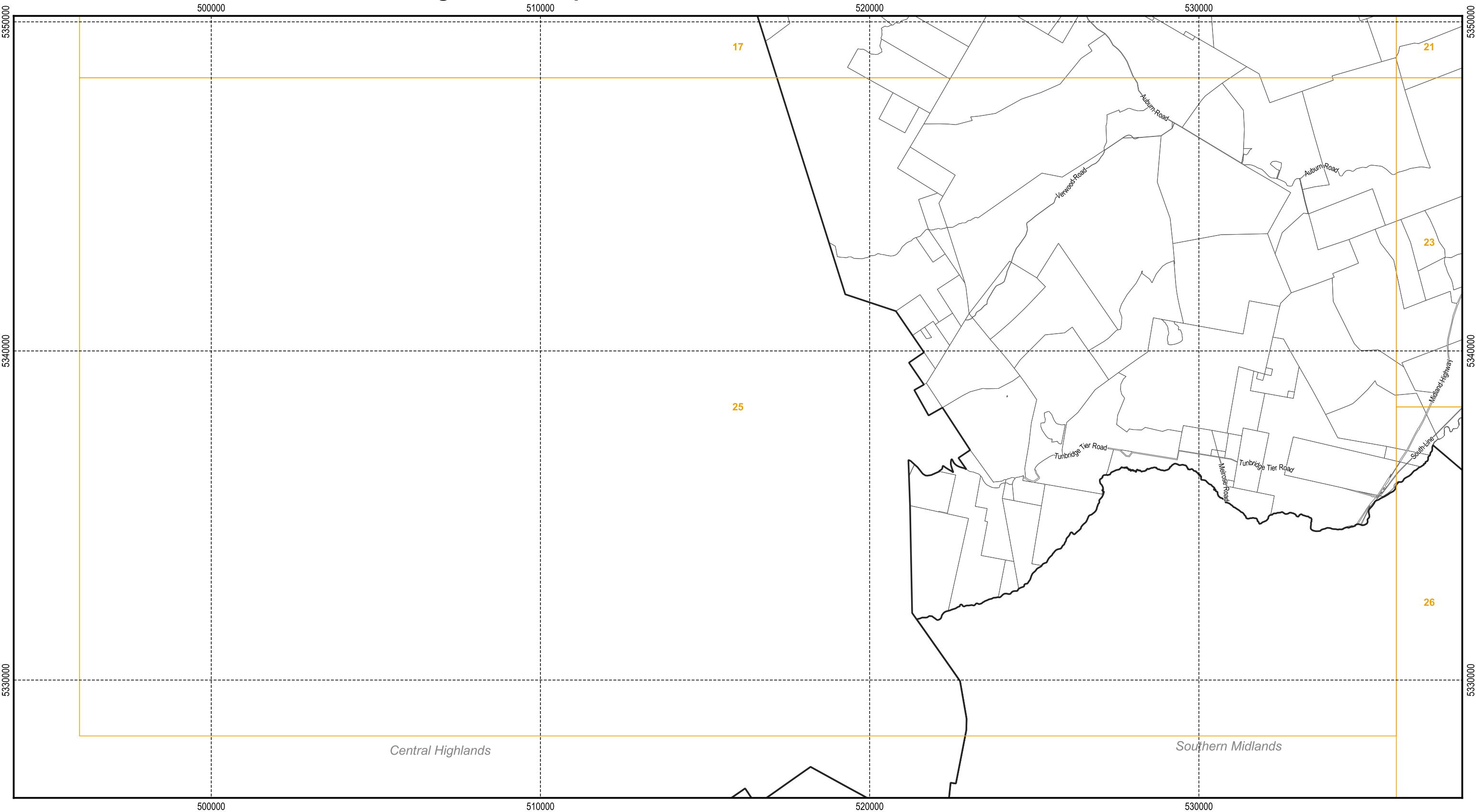
500 1,000 1,500 2,000 2,500 m




Scale: 1:55,000 when printed at A3
Coordinate system: GDA94 MGA Zone 55
Planning data from Northern Midlands Council
Base topographic data from the LIST © State of Tasmania
Print Date: 20/09/2021 Cadastre Date: 11/06/2021




Tasmanian Planning Scheme - Specific Area Plan: Northern Midlands Local Provisions Schedule



Legend

 Specific Area Plans

 Cadastral parcels



N

Map 25 of 46



1,000 2,000 3,000 4,000 5,000 m

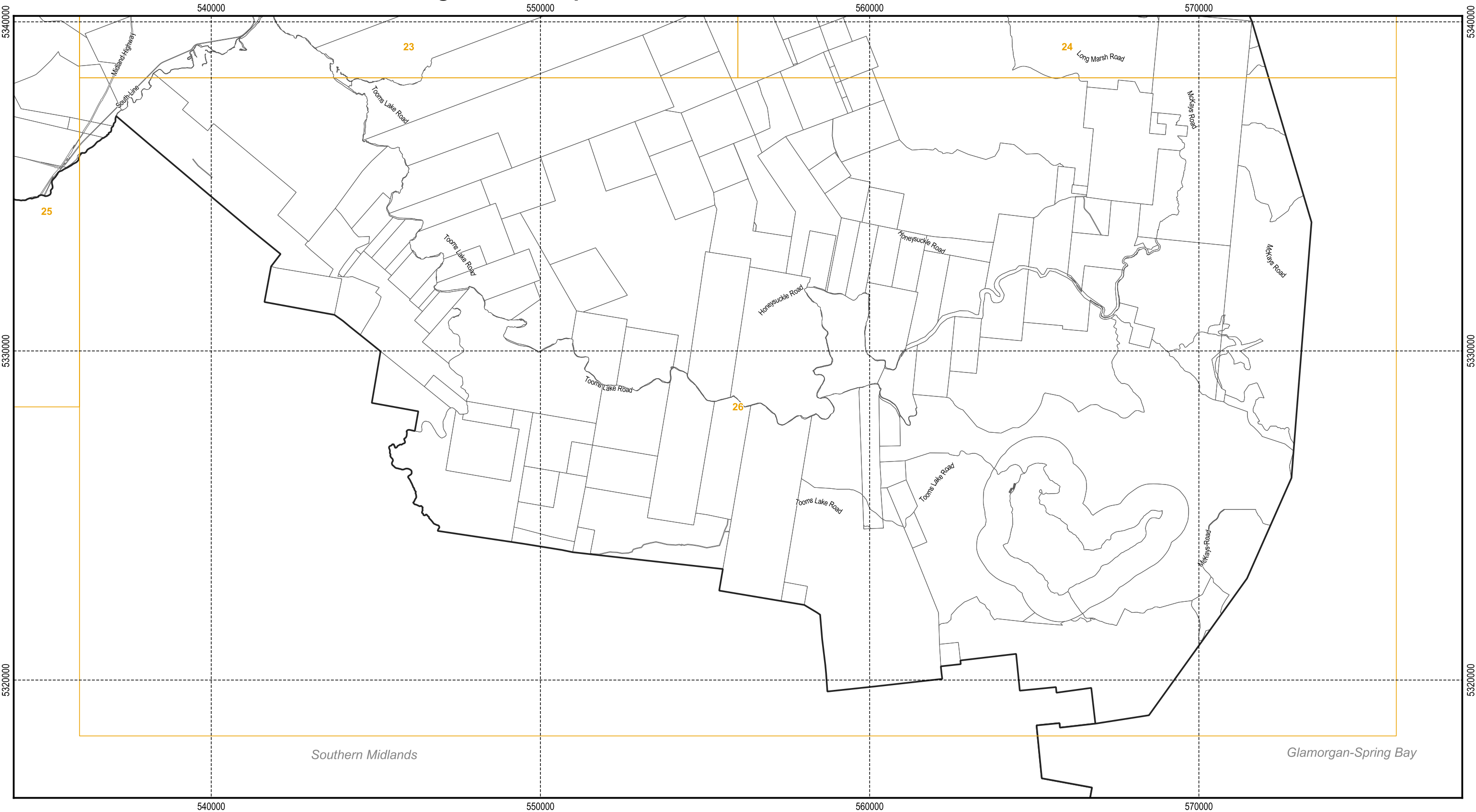


NORTHERN
MIDLANDS
COUNCIL

Scale: 1:110,000 when printed at A3
Coordinate system: GDA94 MGA Zone 55
Planning data from Northern Midlands Council
Base topographic data from the LIST © State of Tasmania
Print Date: 20/09/2021 Cadastre Date: 11/06/2021



Tasmanian Planning Scheme - Specific Area Plan: Northern Midlands Local Provisions Schedule



Legend

Specific Area Plans

Cadastral parcels

Map 26 of 46

1,000

2,000

3,000

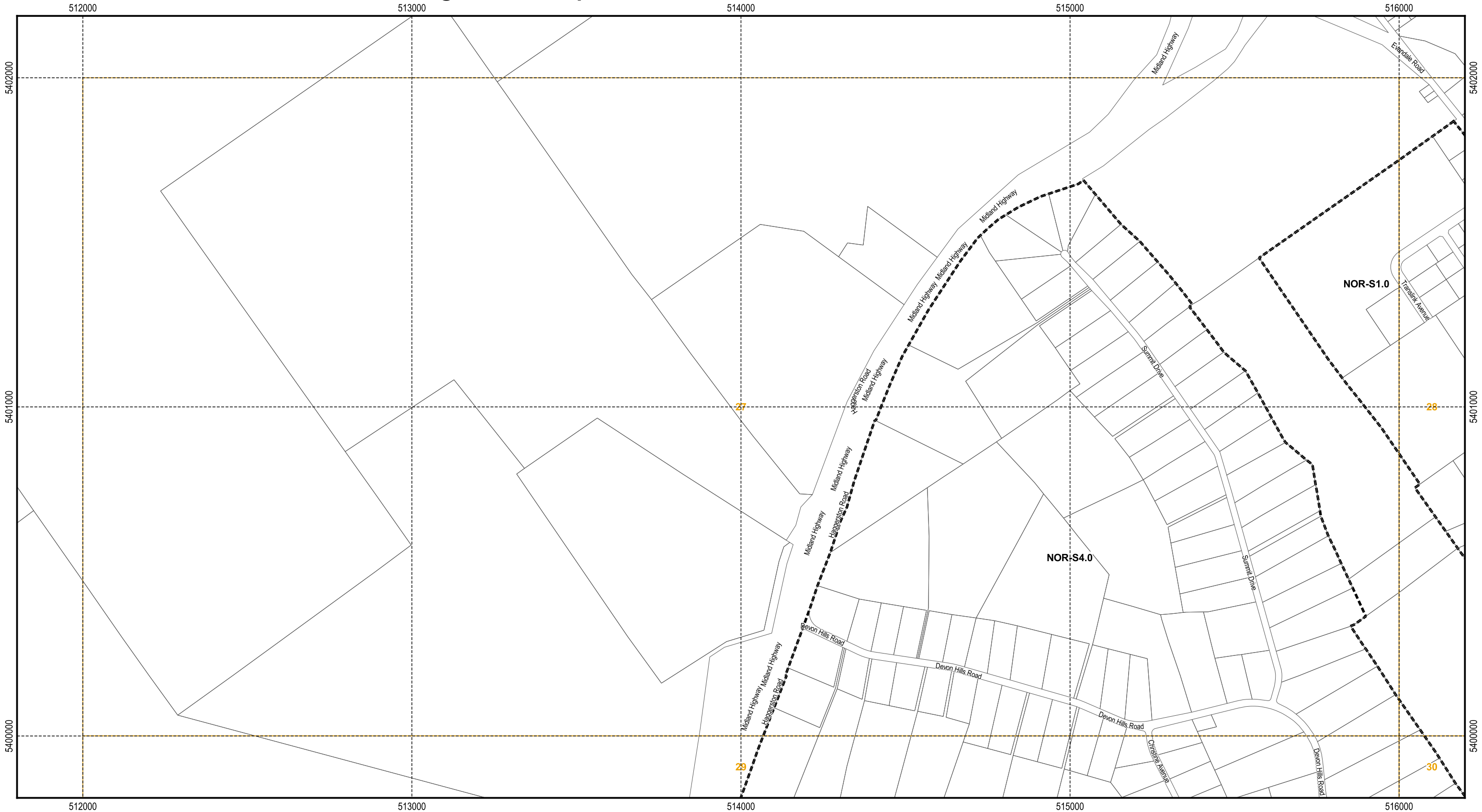
4,000

5,000 m



NORTHERN
MIDLANDS
COUNCIL

Scale: 1:110,000 when printed at A3
Coordinate system: GDA94 MGA Zone 55
Planning data from Northern Midlands Council
Base topographic data from the LIST © State of Tasmania
Print Date: 20/09/2021 Cadastre Date: 11/06/2021


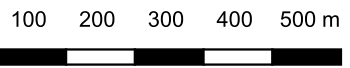
Tasmanian Planning Scheme - Specific Area Plan: Northern Midlands Local Provisions Schedule




Legend

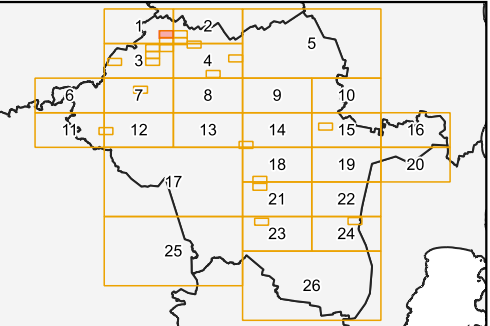
 Specific Area Plans
  Cadastral parcels

Map 27 of 46

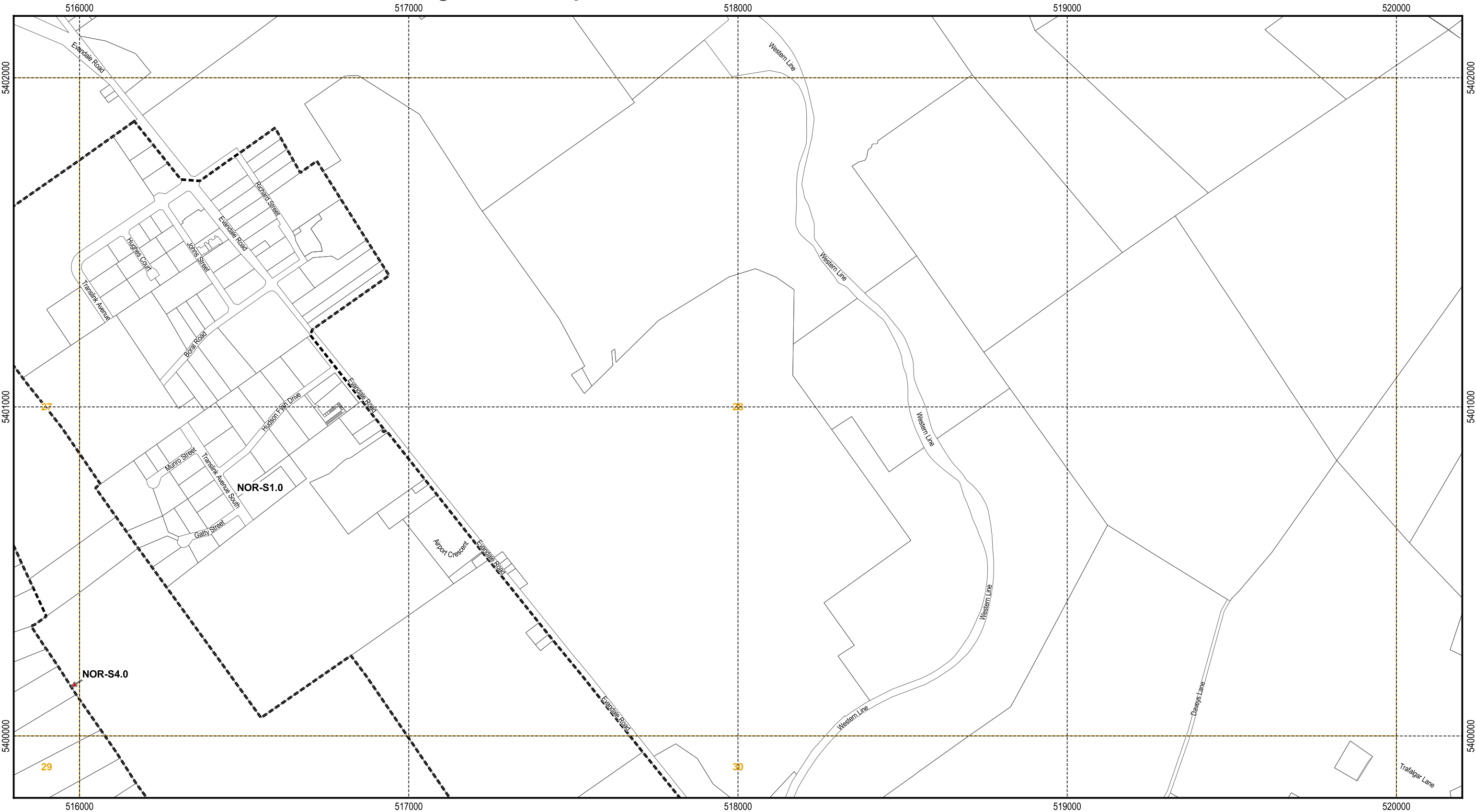



Scale: 1:11,000 when printed at A3
 Coordinate system: GDA94 MGA Zone 55
 Planning data from Northern Midlands Council
 Base topographic data from the LIST © State of Tasmania
 Print Date: 20/09/2021 Cadastre Date: 11/06/2021


 NORTHERN MIDLANDS COUNCIL



Tasmanian Planning Scheme - Specific Area Plan: Northern Midlands Local Provisions Schedule



Legend

Specific Area Plans

Cadastral parcels

Map 28 of 46

100

200

300

400

500 m

Scale: 1:11,000 when printed at A3
Coordinate system: GDA94 MGA Zone 55
Planning data from Northern Midlands Council
Base topographic data from the LIST © State of Tasmania
Print Date: 20/09/2021 Cadastre Date: 11/06/2021

Tasmanian Planning Scheme - Specific Area Plan: Northern Midlands Local Provisions Schedule



Legend

Specific Area Plans

Cadastral parcels

N

Map 29 of 46

100

200

300

400

500 m

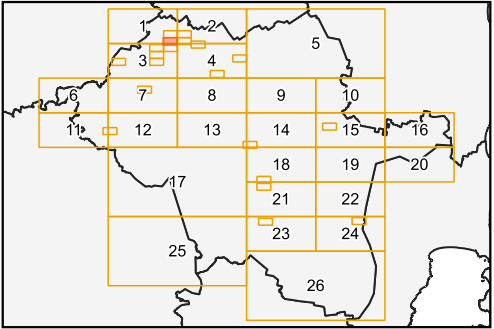
Scale: 1:11,000 when printed at A3

Coordinate system: GDA94 MGA Zone 55

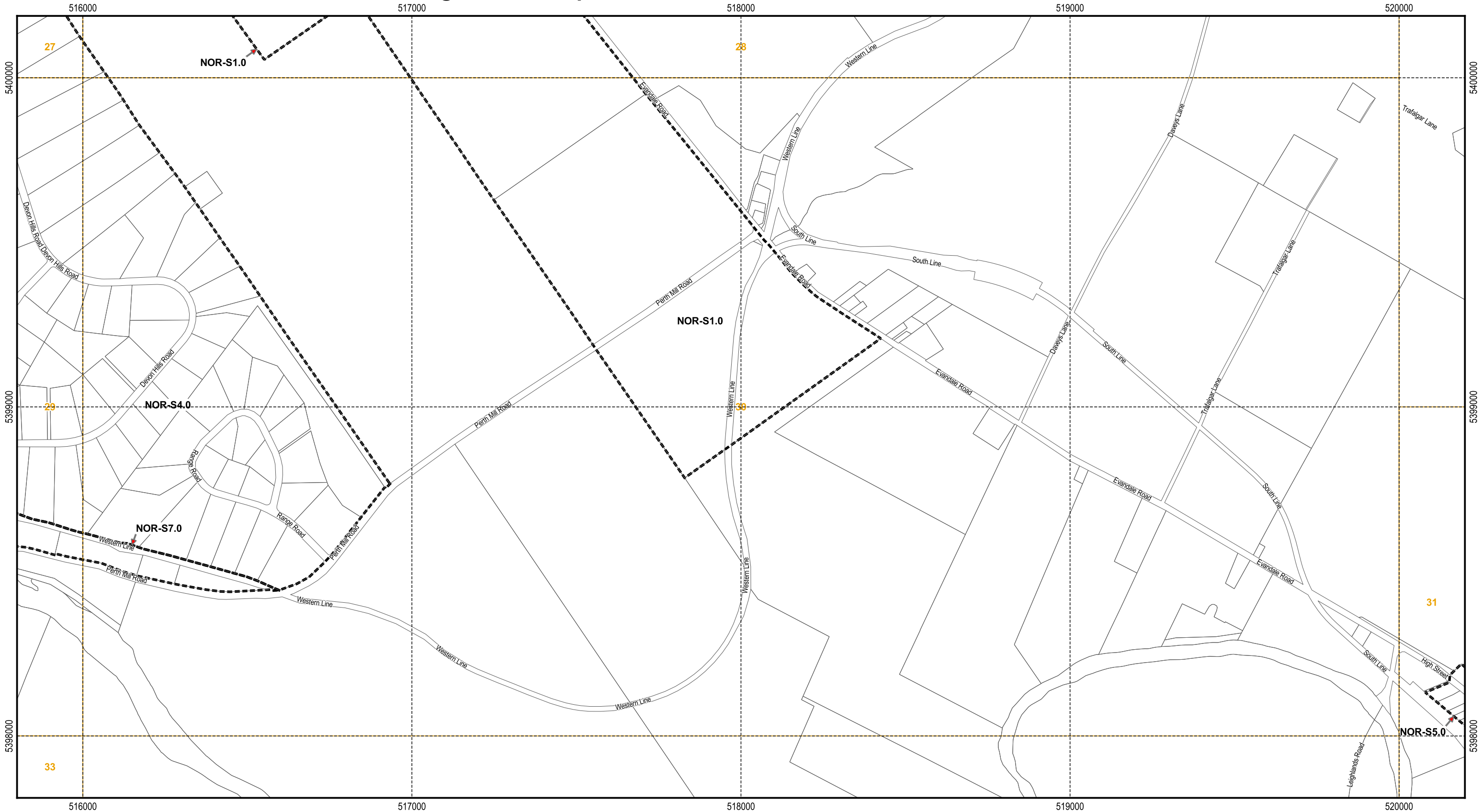
Planning data from Northern Midlands Council

Base topographic data from the LIST © State of Tasmania


Print Date: 20/09/2021 Cadastre Date: 11/06/2021




Tasmanian Planning Scheme - Specific Area Plan: Northern Midlands Local Provisions Schedule



Legend

 Specific Area Plans

 Cadastral parcels



Map 30 of 46

100200300400500 m





NORTHERN
MIDLANDS
COUNCIL

Scale: 1:11,000 when printed at A3

Coordinate system: GDA94 MGA Zone 55

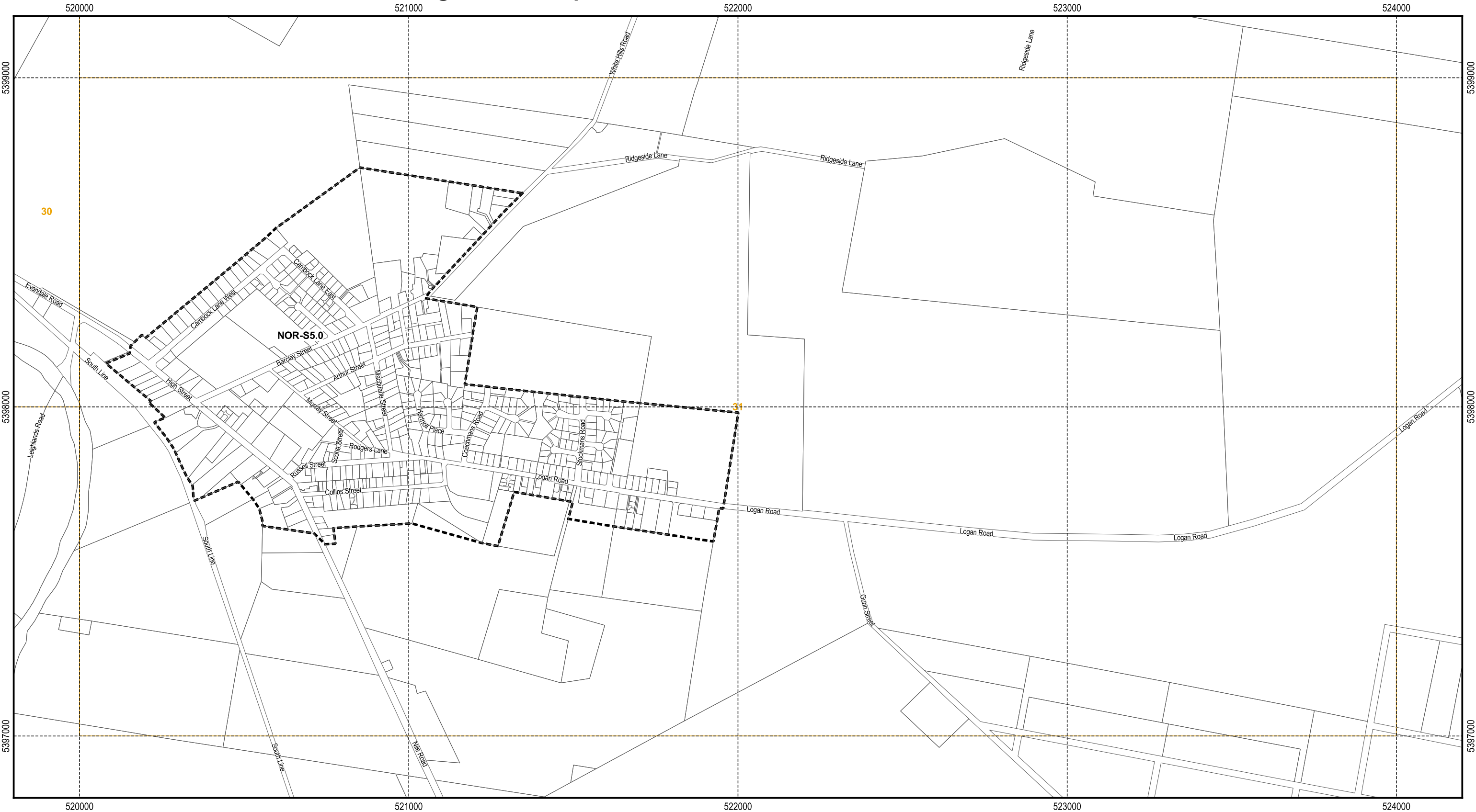
Planning data from Northern Midlands Council

Base topographic data from the LIST © State of Tasmania

Print Date: 20/09/2021 Cadastre Date: 11/06/2021



Tasmanian Planning Scheme - Specific Area Plan: Northern Midlands Local Provisions Schedule

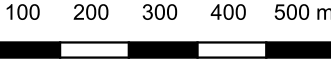


Legend

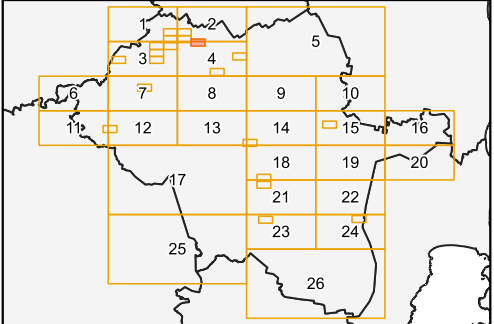
Specific Area Plans Cadastral parcels



Map 31 of 46



Scale: 1:11,000 when printed at A3
Coordinate system: GDA94 MGA Zone 55
Planning data from Northern Midlands Council
Base topographic data from the LIST © State of Tasmania
Print Date: 20/09/2021 Cadastre Date: 11/06/2021



Tasmanian Planning Scheme - Specific Area Plan: Northern Midlands Local Provisions Schedule

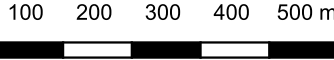


Legend

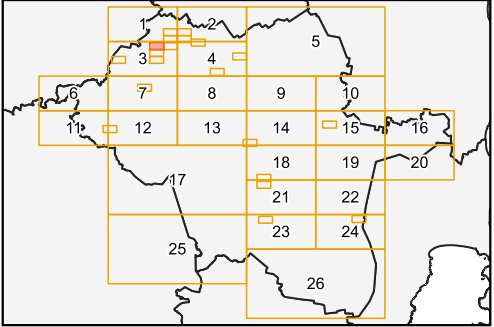
- Specific Area Plans Cadastral parcels



Map 32 of 46




Scale: 1:11,000 when printed at A3
Coordinate system: GDA94 MGA Zone 55
Planning data from Northern Midlands Council
Base topographic data from the LIST © State of Tasmania
Print Date: 20/09/2021 Cadastre Date: 11/06/2021




Tasmanian Planning Scheme - Specific Area Plan: Northern Midlands Local Provisions Schedule



Legend

 Specific Area Plans

 Cadastral parcels



N

Map 33 of 46

100

200

300

400

500 m





NORTHERN
MIDLANDS
COUNCIL

Scale: 1:11,000 when printed at A3
Coordinate system: GDA94 MGA Zone 55
Planning data from Northern Midlands Council
Base topographic data from the LIST © State of Tasmania
Print Date: 20/09/2021 Cadastre Date: 11/06/2021

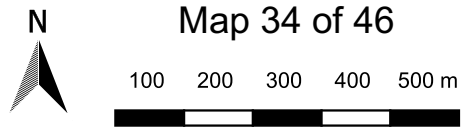


Tasmanian Planning Scheme - Specific Area Plan: Northern Midlands Local Provisions Schedule

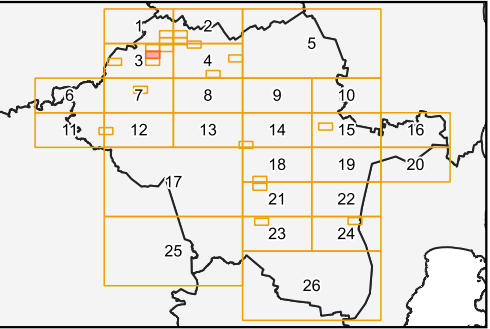


Legend

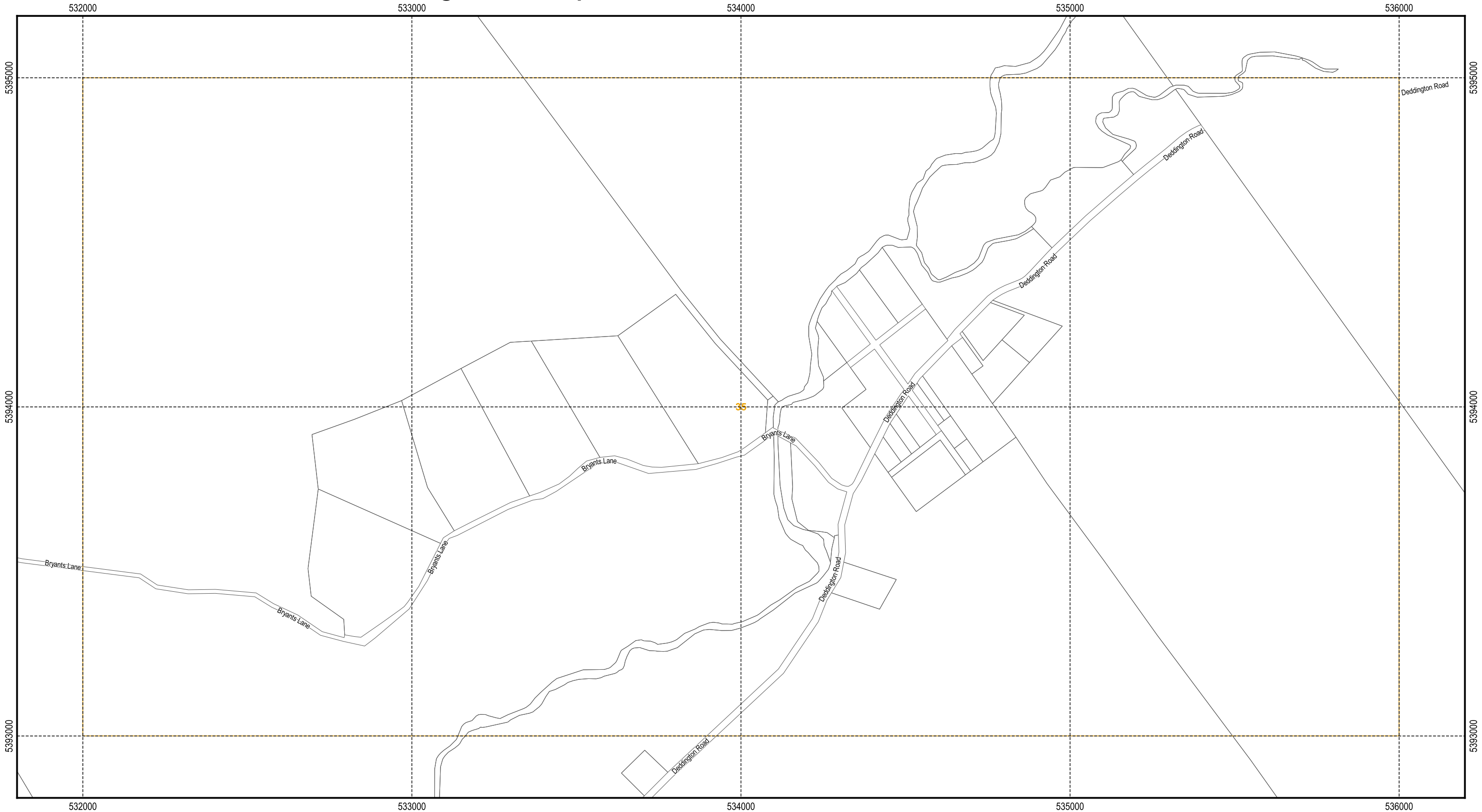
Specific Area Plans Cadastral parcels



Scale: 1:11,000 when printed at A3
Coordinate system: GDA94 MGA Zone 55
Planning data from Northern Midlands Council
Base topographic data from the LIST © State of Tasmania
Print Date: 20/09/2021 Cadastre Date: 11/06/2021



Tasmanian Planning Scheme - Specific Area Plan: Northern Midlands Local Provisions Schedule



Legend

Specific Area Plans Cadastral parcels

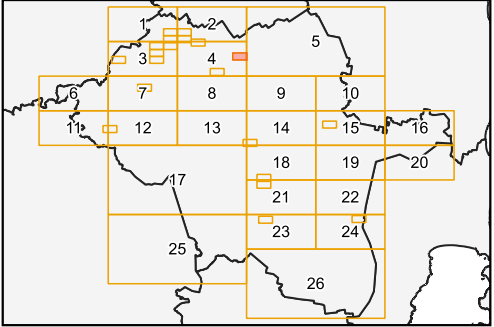


Map 35 of 46

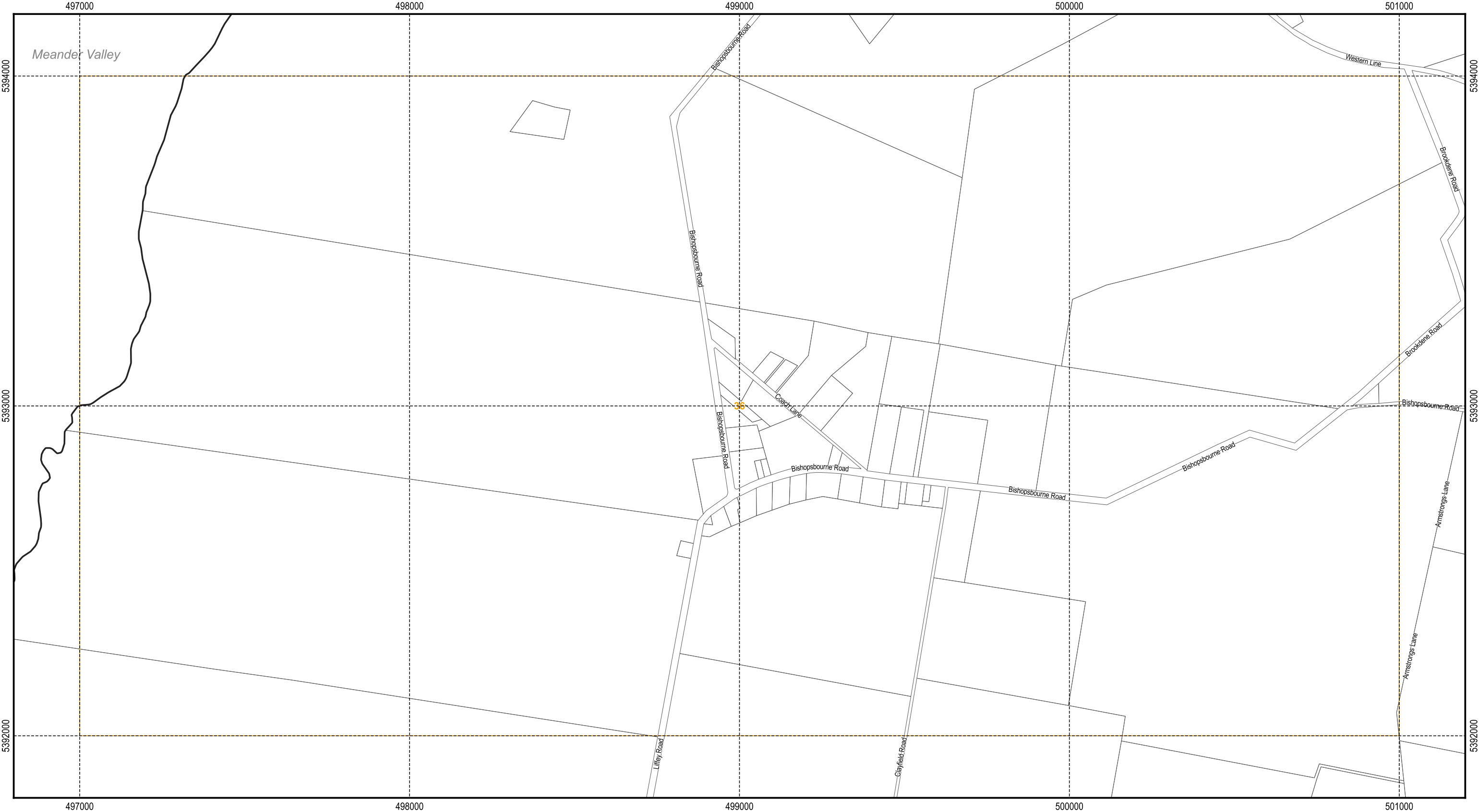
100 200 300 400 500 m



Scale: 1:11,000 when printed at A3
Coordinate system: GDA94 MGA Zone 55
Planning data from Northern Midlands Council
Base topographic data from the LIST © State of Tasmania
Print Date: 20/09/2021 Cadastre Date: 11/06/2021



Tasmanian Planning Scheme - Specific Area Plan: Northern Midlands Local Provisions Schedule



Legend

Specific Area Plans

Cadastral parcels

N

Map 36 of 46

100200300400500

m

NORTHERN
MIDLANDS
COUNCIL

Scale: 1:11,000 when printed at A3

Coordinate system: GDA94 MGA Zone 55

Planning data from Northern Midlands Council

Base topographic data from the LIST © State of Tasmania

Print Date: 20/09/2021 Cadastre Date: 11/06/2021



Tasmanian Planning Scheme - Specific Area Plan: Northern Midlands Local Provisions Schedule




Legend

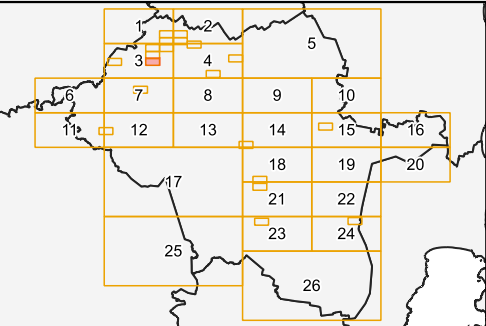
 Specific Area Plans  Cadastral parcels

Map 37 of 46

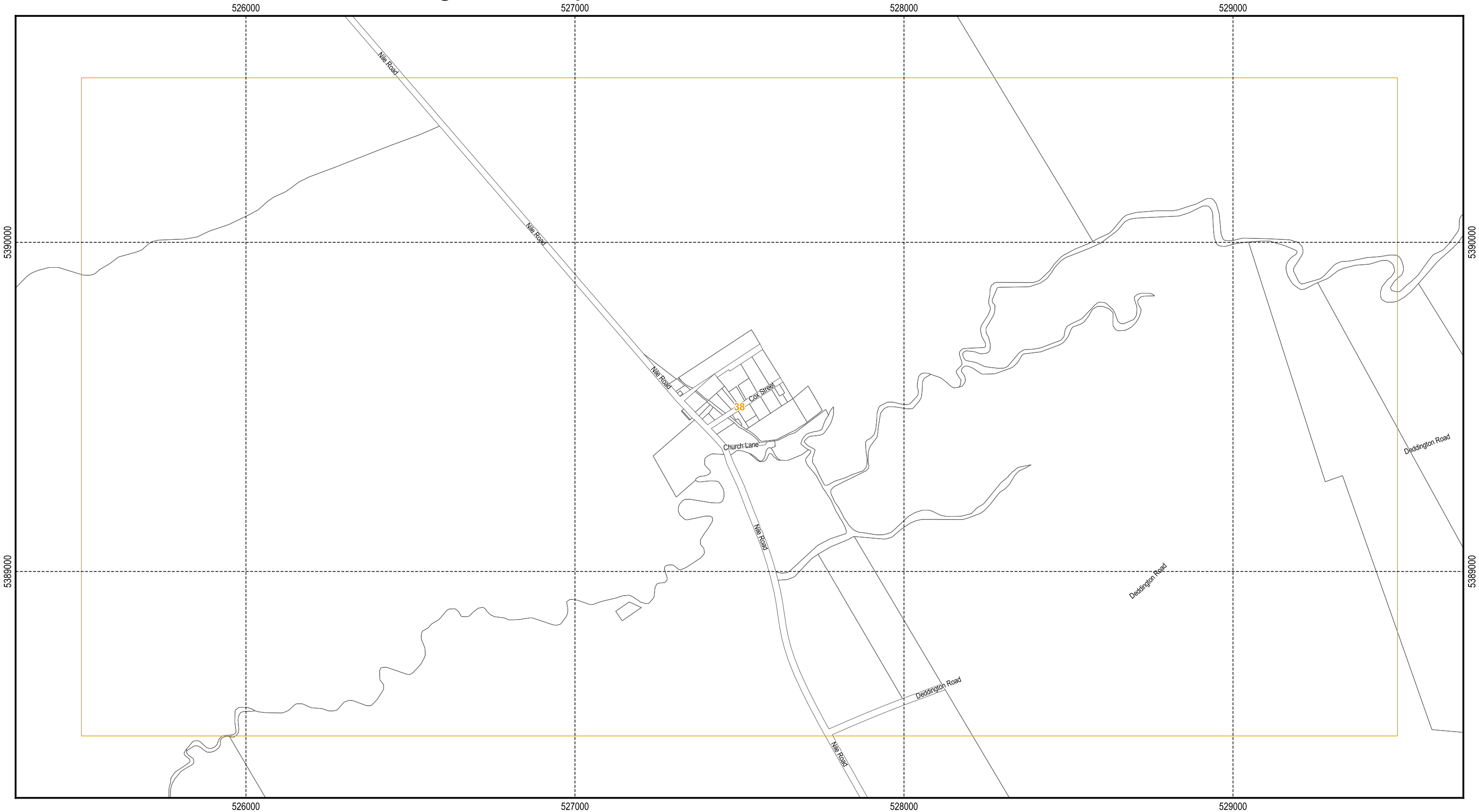
 

Scale: 1:11,000 when printed at A3
Coordinate system: GDA94 MGA Zone 55
Planning data from Northern Midlands Council
Base topographic data from the LIST © State of Tasmania
Print Date: 20/09/2021 Cadastre Date: 11/06/2021







Tasmanian Planning Scheme - Specific Area Plan: Northern Midlands Local Provisions Schedule



Legend

 Specific Area Plans

 Cadastral parcels



N

Map 38 of 46

100

200

300

400

500 m





NORTHERN
MIDLANDS
COUNCIL

Scale: 1:11,000 when printed at A3
Coordinate system: GDA94 MGA Zone 55
Planning data from Northern Midlands Council
Base topographic data from the LIST © State of Tasmania
Print Date: 20/09/2021 Cadastre Date: 11/06/2021



Tasmanian Planning Scheme - Specific Area Plan: Northern Midlands Local Provisions Schedule



Legend

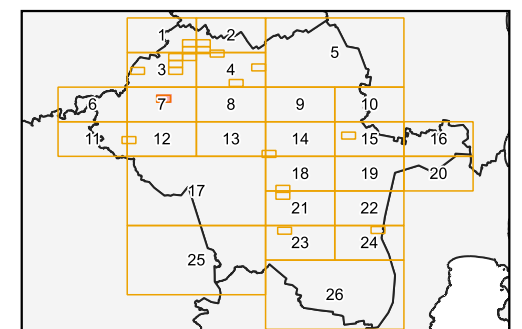
- Specific Area Plans
- Cadastral parcels



Map 39 of 46



Scale: 1:11,000 when printed at A3
 Coordinate system: GDA94 MGA Zone 55
 Planning data from Northern Midlands Council
 Base topographic data from the LIST © State of Tasmania
 Print Date: 20/09/2021 Cadastre Date: 11/06/2021



Tasmanian Planning Scheme - Specific Area Plan: Northern Midlands Local Provisions Schedule



Legend

Specific Area Plans

Cadastral parcels

N

Map 40 of 46

100

200

300

400

500 m

NORTHERN MIDLANDS COUNCIL

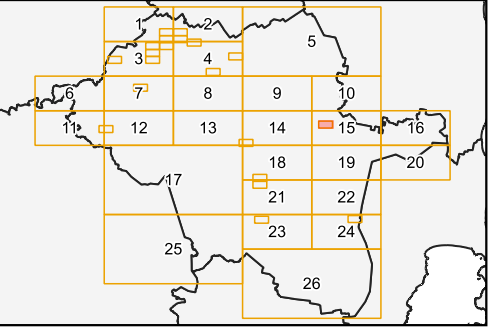
Scale: 1:11,000 when printed at A3

Coordinate system: GDA94 MGA Zone 55

Planning data from Northern Midlands Council

Base topographic data from the LIST © State of Tasmania


Print Date: 20/09/2021 Cadastre Date: 11/06/2021




Tasmanian Planning Scheme - Specific Area Plan: Northern Midlands Local Provisions Schedule



Legend

 Specific Area Plans

 Cadastral parcels



N

Map 41 of 46



100 200 300 400 500 m

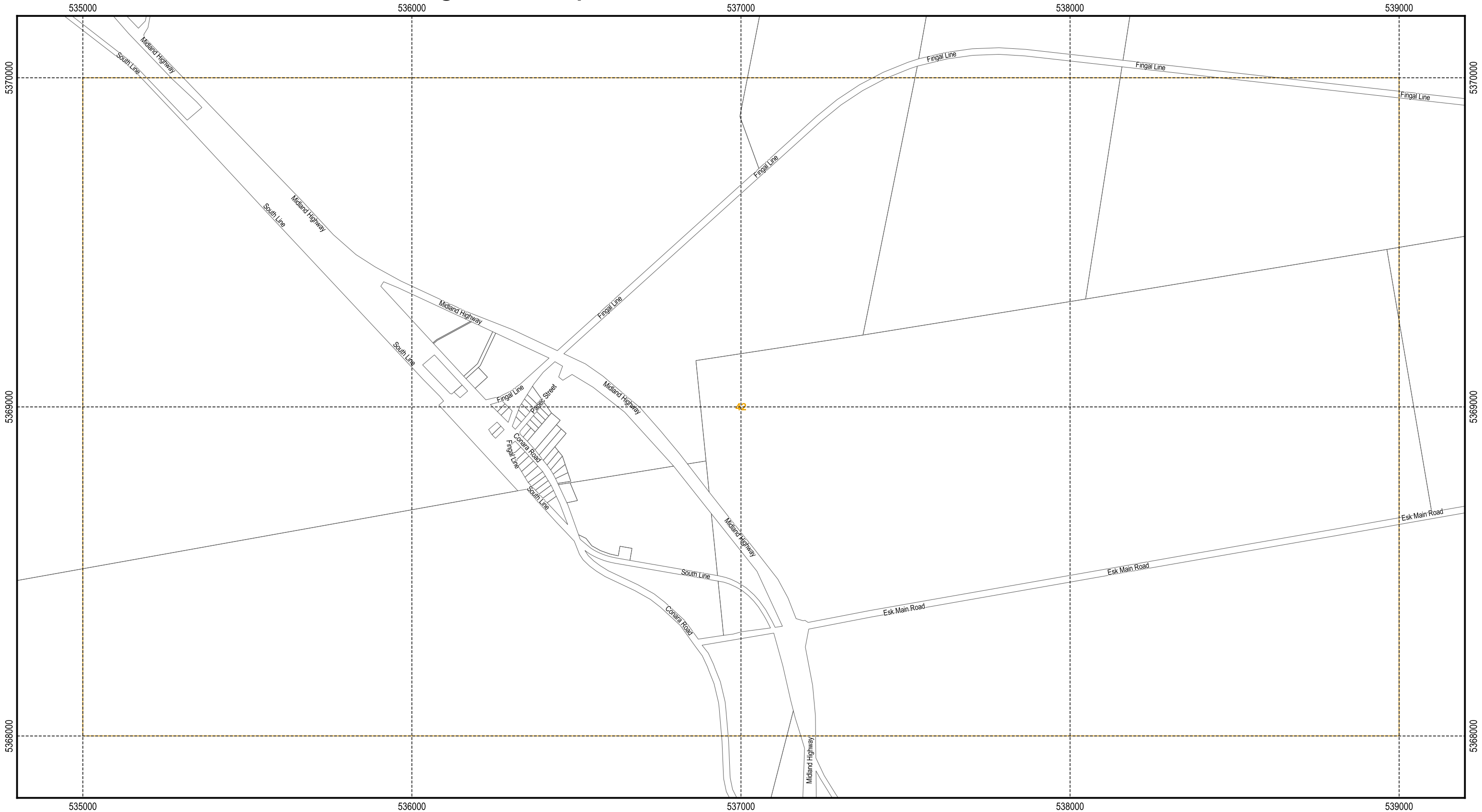


NORTHERN
MIDLANDS
COUNCIL


Scale: 1:11,000 when printed at A3
Coordinate system: GDA94 MGA Zone 55
Planning data from Northern Midlands Council
Base topographic data from the LIST © State of Tasmania
Print Date: 20/09/2021 Cadastre Date: 11/06/2021



Tasmanian Planning Scheme - Specific Area Plan: Northern Midlands Local Provisions Schedule

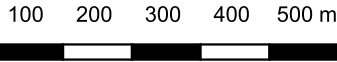


Legend

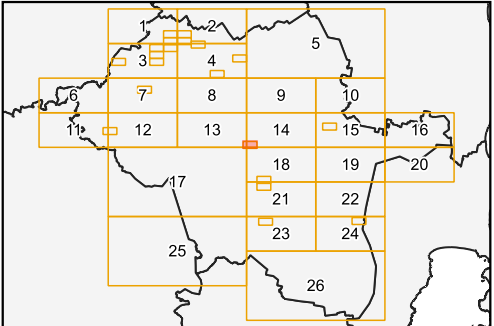
-  Specific Area Plans  Cadastral parcels



Map 42 of 46



Scale: 1:11,000 when printed at A3
Coordinate system: GDA94 MGA Zone 55
Planning data from Northern Midlands Council
Base topographic data from the LIST © State of Tasmania
Print Date: 20/09/2021 Cadastre Date: 11/06/2021



Tasmanian Planning Scheme - Specific Area Plan: Northern Midlands Local Provisions Schedule




Legend

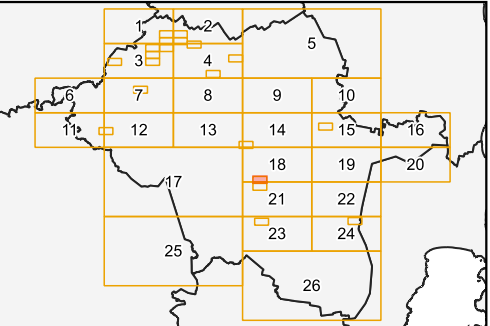
- Specific Area Plans
- Cadastral parcels



Map 43 of 46



Scale: 1:11,000 when printed at A3
Coordinate system: GDA94 MGA Zone 55
Planning data from Northern Midlands Council
Base topographic data from the LIST © State of Tasmania
Print Date: 20/09/2021 Cadastre Date: 11/06/2021



Tasmanian Planning Scheme - Specific Area Plan: Northern Midlands Local Provisions Schedule

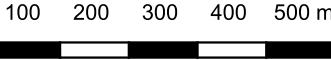


Legend

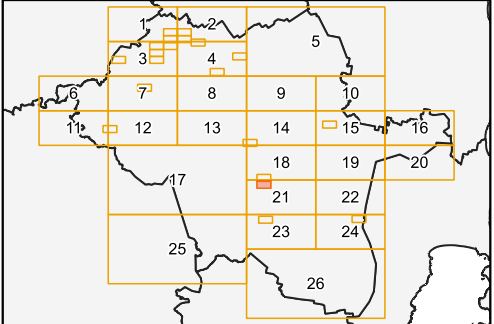
Specific Area Plans Cadastral parcels



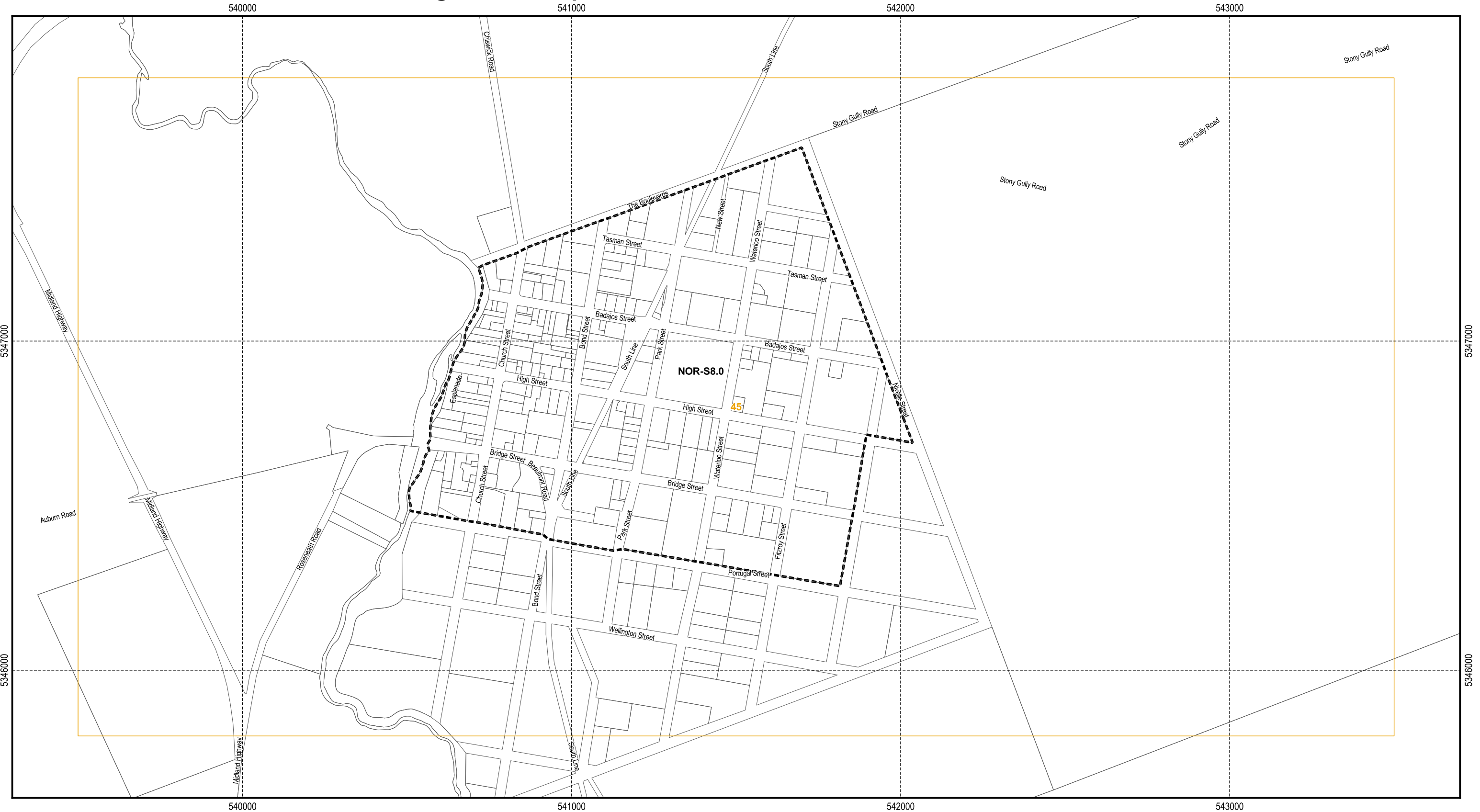
Map 44 of 46



Scale: 1:11,000 when printed at A3
Coordinate system: GDA94 MGA Zone 55
Planning data from Northern Midlands Council
Base topographic data from the LIST © State of Tasmania
Print Date: 20/09/2021 Cadastre Date: 11/06/2021



Tasmanian Planning Scheme - Specific Area Plan: Northern Midlands Local Provisions Schedule

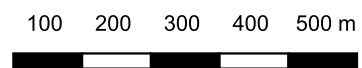


Legend

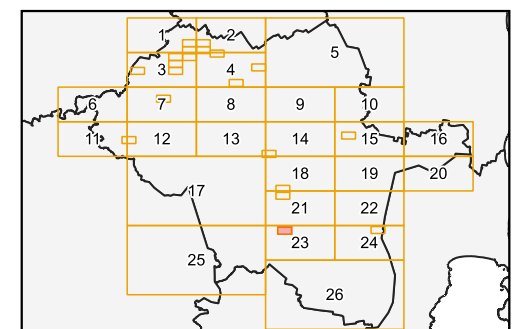
- Specific Area Plans
- Cadastral parcels



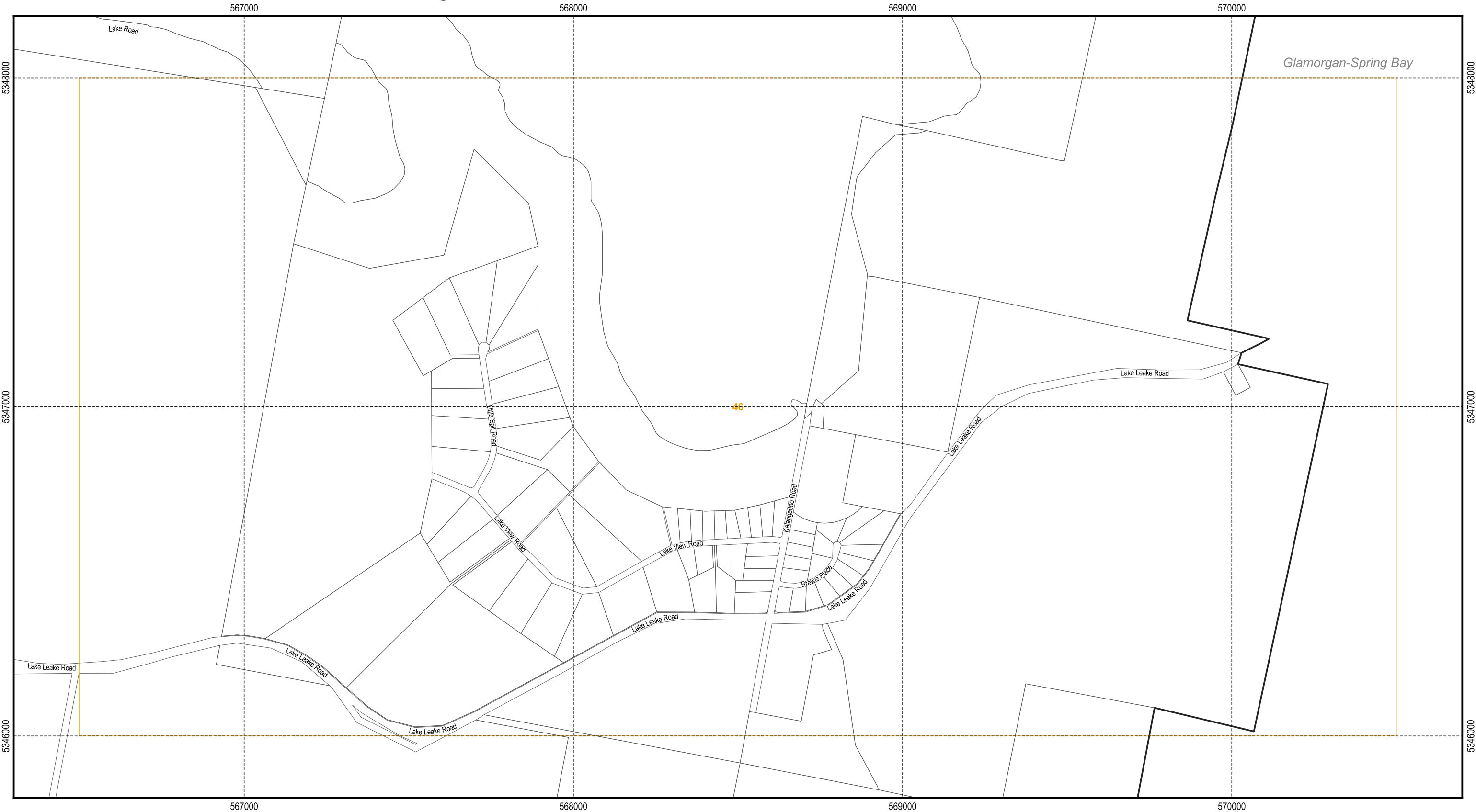
Map 45 of 46



Scale: 1:11,000 when printed at A3
 Coordinate system: GDA94 MGA Zone 55
 Planning data from Northern Midlands Council
 Base topographic data from the LIST © State of Tasmania
 Print Date: 20/09/2021 Cadastre Date: 11/06/2021



Tasmanian Planning Scheme - Specific Area Plan: Northern Midlands Local Provisions Schedule



Legend

Specific Area Plans

Cadastral parcels

N

Map 46 of 46

100200300400500 m



NORTHERN
MIDLANDS
COUNCIL

Scale: 1:11,000 when printed at A3

Coordinate system: GDA94 MGA Zone 55

Planning data from Northern Midlands Council

Base topographic data from the LIST © State of Tasmania

Print Date: 20/09/2021 Cadastre Date: 11/06/2021

